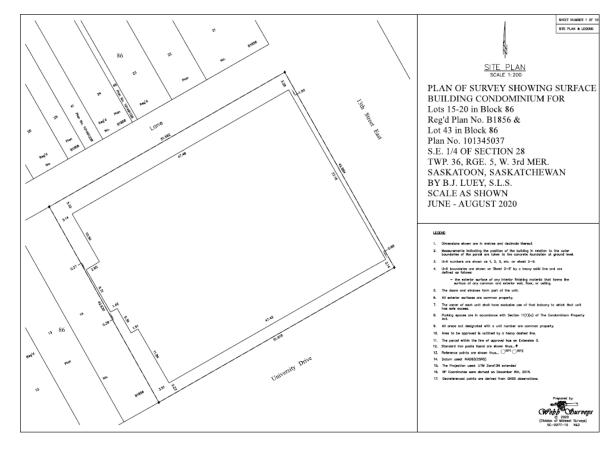
# LAND USE APPLICATIONS RECEIVED FOR THE PERIOD FROM September 1, 2020 To September 30, 2020

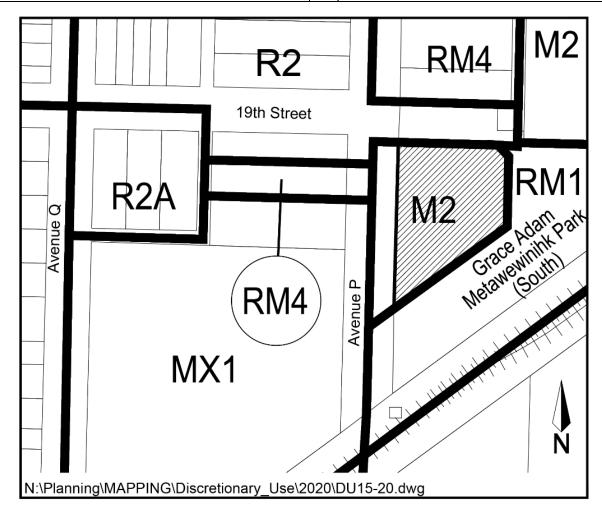
## Condominium

Application No:	5/20
Applicant:	Escala Development Corp. c/o Midwest
	Surveys
Civic Address:	637 University Drive
Legal Description:	Lots 15-20, Block 86, Plan No. B1856 &
	Lot 43, Block 86, Plan No. 101345037
Neighbourhood:	Nutana
Existing Zoning:	RM5 – High Density Multiple-Unit
	Dwelling District
Proposed Use:	A seven storey residential condominium
	consisting of 51 residential units & 90
	underground parking units.
Date Received:	September 24, 2020



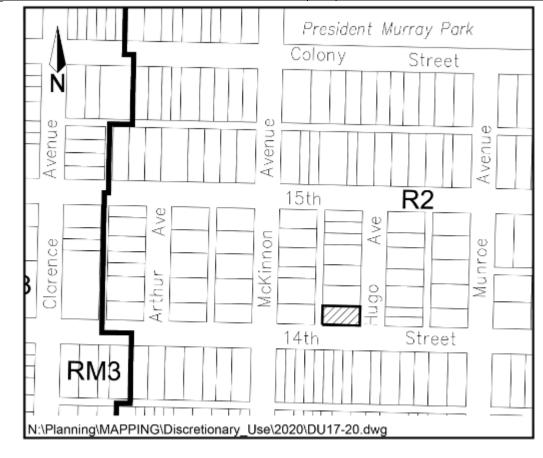
Discretionary Use	
Application No:	D14/20
Applicant:	Graeme Bouvier
Civic Address:	401 26th Street West
Legal Description:	Lot 1, Block 20, Plan No. G582
Neighbourhood:	Montgomery
Zoning Designation:	R2A – Low Density Residential Infill
	District
Proposed Use:	Garage Suite
Date Received:	September 15, 2020
R2  26th  25th	Street R2A
N:\Planning\MAPPING\Discretionar	ry_Use\2020\DU14-20.dwg

Application No:	D15/20
Applicant:	Central Urban Metis Federation Inc.
Civic Address:	412 Avenue P South
Legal Description:	Parcel F, Plan No. 102052325
Neighbourhood:	Montgomery
Zoning Designation:	M2 – Community Institutional Service
	District
Proposed Use:	Special Needs Housing (30 units)
Date Received:	September 17, 2020

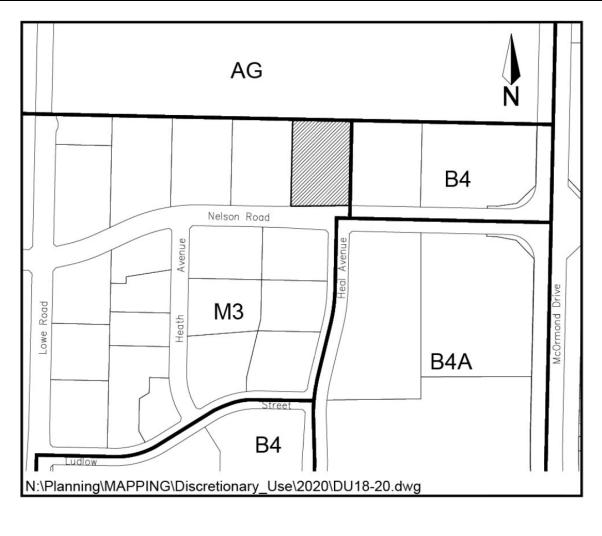


Discretionary Use	
Application No:	D16/20
Applicant:	Realescapes Investments Inc.
	Shelley & Laddie Wesolowski
Civic Address:	703 5th Street East
Legal Description:	Parcels 120120118, 120318836
Neighbourhood:	Haultain
Zoning Designation:	R2 – One and Two Unit Residential
	District
Proposed Use:	Short-term rental property
Date Received:	September 17, 2020
5th  5th  N:\Planning\MAPPING\Discretionary_Use\202	Street  Street  Street  Street  Street  DONDU16-20.dwg

D17/20
Realescapes Investments Inc.
Shelley & Laddie Wesolowski
320 Hugo Avenue
Parcels 120152977, 120155510
Varsity View
R2 – One and Two Unit Residential
District
Short-term rental property
September 17, 2020



D18/20
Jagriti Dhingra
431 Nelson Road
Commercial Property,
Plan No. 01SA04536
University Heights Suburban Centre
M3 – General Institutional Service District
Child Care Centre
September 30, 2020

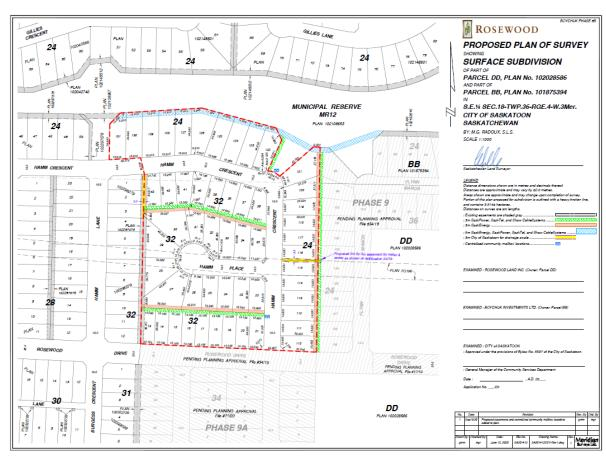


Rezoning


Application No:	Z9/20
Applicant:	Meridian Development Corporation
Civic Address:	838 Spadina Crescent
Legal Description:	Lot 19, Block 171, Plan No. 99SA32572,
	Ext. 0
Neighbourhood:	Downtown
Existing Zoning:	M4 – Core Area Institutional Service
	District
Proposed Use:	Zoning Bylaw Text Amendment- 9.4.4
	amend the M4 zone to increase
	opportunity for restaurants as a permitted
	use.
Date Received:	September 15, 2020
A. B.	

Existing Zoning .	District
Proposed Use:	Zoning Bylaw Text Amendment- 9.4.4
·	amend the M4 zone to increase
	opportunity for restaurants as a permitted
	use.
Date Received:	September 15, 2020
No Map	

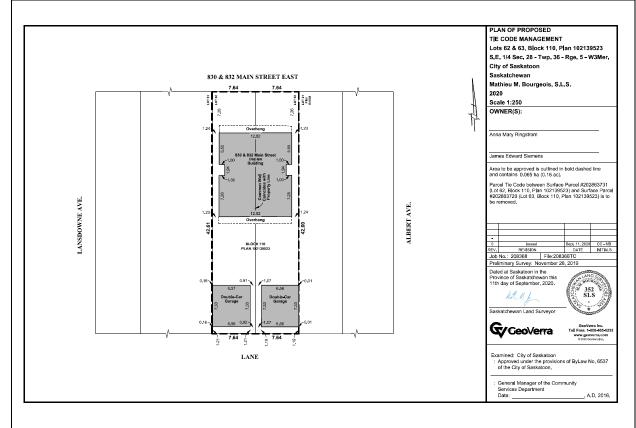
Application No:	38/20
Applicant:	Meridian Surveys c/o Boychuk
	Investments Ltd.
Civic Address:	Rosewood Phase 9B
	Hamm Crescent & Hamm Place
Legal Description:	Part of Parcel DD, Plan No. 102028586
	Part of Parcel BB, Plan No. 101875394
Neighbourhood:	Rosewood
Existing Zoning:	RMTN – Townhouse Residential District
Proposed Use:	New proposed subdivision
Date Received:	September 21, 2020
	,



Application No:	39/20
Applicant:	Meridian Surveys c/o Dream Asset
	Management Corporation
Civic Address:	11th Street West (Road Closure)
Legal Description:	Lot 1, Block 41, Plan No. G436
Neighbourhood:	Montgomery Place
Existing Zoning:	FUD – Future Urban Development District
Proposed Use:	To consolidate the existing lots and
	streets with the SE 26-36-6W3, except for
	those portions of 12th Street & Wabash
	Avenue that are adjacent to parcel C & D.
Date Received:	September 25, 2020



Application No:	40/20
Applicant:	Altus Group
	c/o Anna Ringstrom & James Siemens
Civic Address:	832 Main Street
Legal Description:	Lot 62, Block 110, Plan No. 102139523
Neighbourhood:	Nutana
Existing Zoning:	R2 – One and Two Unit Residential
	District
Proposed Use:	Tie code removal for duplex
Date Received:	September 25, 2020



Application No:	41/20
Applicant:	Webb Surveys
	c/o Meridian Development
Civic Address:	418 Nelson Road & 222 Heal Avenue
Legal Description:	Lots 5 & 6, Block 437,
	Plan No. 01SA04536
Neighbourhood:	University Heights Suburban Centre
Existing Zoning:	M3 – General Institutional Service District
Proposed Use:	To take existing lot and create a 2-unit
	residential bare land condominium
Date Received:	September 25, 2020

