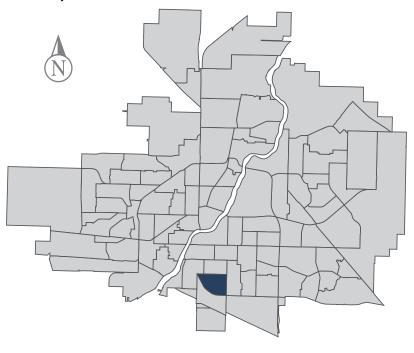
# Avalon

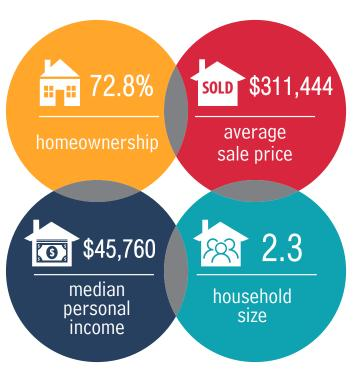
## MUNICIPAL WARD 7

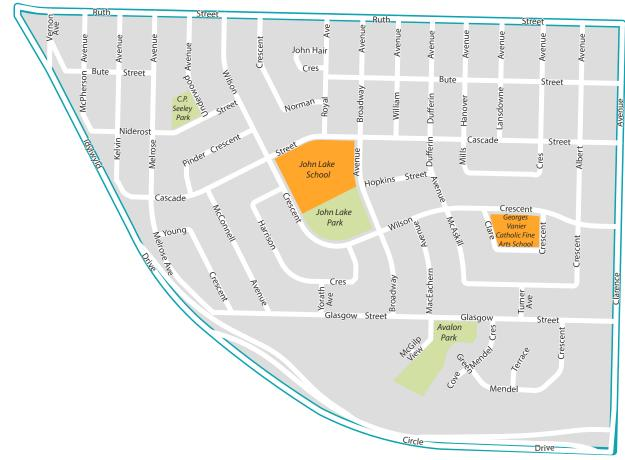


Population 3,382



# COMMUNITY QUICK FACTS





## **AVALON**

# 3427 3347 3362 3382 2020 2021 2022 2023 Source: eHealth Saskatchewan, 2023

#### Age Group

#### **Ethnic Diversity**

Higher number indicates greater diversity	2021
Avalon	0.17
Saskatoon	0.46

Source: eHealth Saskatchewan, 2023

Source: 2021 Census

Mother Tongue	
Top Languages	2021
English	2765
French	40
German	20
Ukrainian	25

#### **Mode of Travel to Work**

Driver: Car, Truck, Van

Passenger: Car, Truck, Van

Public Transit

50

Walked

40

Bicycle

30

Other

15

Source: 2021 Census Long Form

2021	2022
3084	3222
0.9	1.0
0.8	0.9
	3084

LV - light vehicles (commercial & private) PV - private passenger vehicle Source: SGI

Education Level	
	2021
No Certificate/diploma/degree	85
High school certificate or equivalent	425
Apprentice/trades certificate/diploma	230
College/CEGEP/non-university cert./dipl.	385
University diploma or degree	105

Source: 2021 Census Long Form

Postsecondary Enrolment			
	2020	2021	2022
Saskatchewan Polytechnic	42	23	44
University of Saskatchewan	140	129	116

Source: Saskatchewan Polytechnic Administrative Office and University of Saskatchewan Registrar's Office

#### **Enrolment by School**

P- Saskatoon Public School	S - Gre	eater Saskatoon	Catholic Schools
	2020	2021	2022
Georges Vanier School (s)	442	391	426
John Lake School (p)	218	223	235



#### **Household Structure** 2021 One-family households 830 Multiple-family households 10 Non-family households 465 Total one-parent families 165 Total households 1375 2.3

# Household size Source: 2021 Census

#### **Age of Dwelling** 2021 Before 1960 **55**% 1961-1980 25% 1981-1990 3% 1991-2000 11% 2001-2005 2% 2006-2010 1% 2011-2016 1% 2016-2021 0%

Source: 2021 Census

<b>Housing Affordability</b>	1	
Median Multiple	2021	2022
Saskatoon	3.98	3.81
Avalon	4.23	3.68
Note: Median Multiple of 3.0 & under is rated as "affordable"		

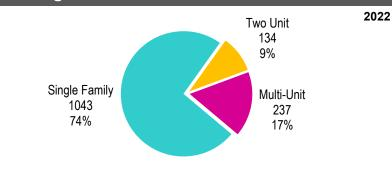
Source: City of Saskatoon, Assessment & Taxation and RBC Economics Research

Housing Costs	
	2021
Average Owner's Major Payments	\$1,320
Average Gross Rent	\$1,196

Source: 2021 Census

#### **Housing by Tenure** 2021 27% Rented Owned 73% Source: 2021 Census

#### **Dwelling Unit Count**



**Total Dwellings** 1414 **Neighbourhood Area 145.8** hectares 360.2 acres **Dwelling Units per Area** 9.7 per hectare 3.9 per acre

Source: City of Saskatoon, Planning & Development

Real Estate Sales			
2022	No. of Sales	Avera	ge Price
Condo Townhouse	0	\$	-
High Rise Apt Condo	0	\$	-
Low Rise Apt Condo	1	\$	132,500
Semi-detached	1	\$	305,000
Semi-detached - two titles	1	\$	422,000
Single Family Dwelling	60	\$	386,276

Source: City of Saskatoon, Assessment & Taxation

Park Space		
2022	Hectares	Acres
Total Park Area	4.0	9.8
Population per Park Area	849.6	343.8

Park Type: N - Neighbourhood D - District MD - Multi-district SU- Special Use I - Industrial

Avalon	N	1.8	4.4
CP Seeley	N	0.5	1.3
John Lake	N	1.7	4.1

Source: City of Saskatoon, Planning & Development

Voter T	urn-ou	t (%)
Provincial	2007	84%
Federal	2008	59%
Civic	2009	36%
Federal	2011	59%
Provincial	2011	62%
Civic	2012	43%
Federal	2015	74%
Provincial	2016	45%
Civic	2016	44%
Federal	2019	73%
Provincial	2020	61%
Civic	2020	37%

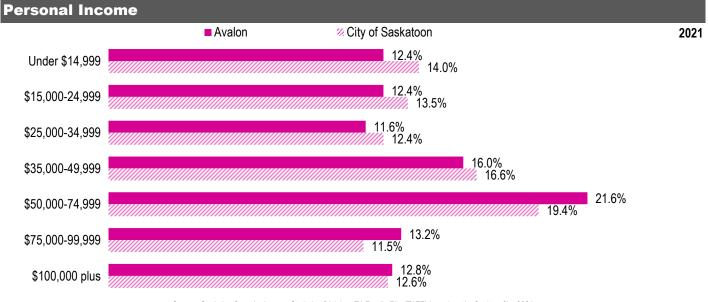
Source: City of Saskatoon, City Clerk's office; Elections Saskatchewan; and Elections Canada

Licensed Home-Based Businesses		
	2021	2022
Saskatoon	5353	5293
Avalon	79	75

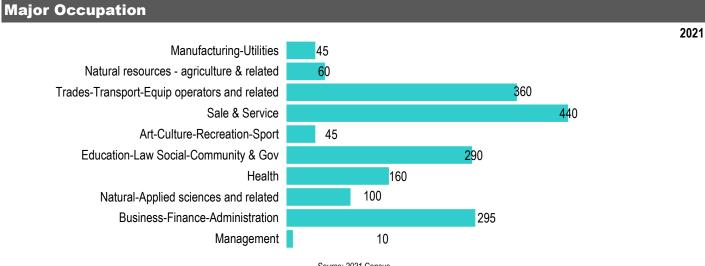
Source: City of Saskatoon, Business License Program

Labour Force		
		2021
	Avalon	Saskatoon
Labour Force Participation Rate	70.1%	69.7%
<b>Economic Dependency Ratio</b>	18.4%	19.5%
Median Total Income (personal)	\$47,530	\$43,820
Provincial Index of Median Income (base=100)	113.00	104.20
Canadian Index of Median Income (base=100)	114.10	105.20

Source: Statistics Canada, Income Statistics Division, T1 Family File (T1FF) based on the final tax file, 2021



Source: Statistics Canada, Income Statistics Division, T1 Family File (T1FF) based on the final tax file, 2021



Source: 2021 Census