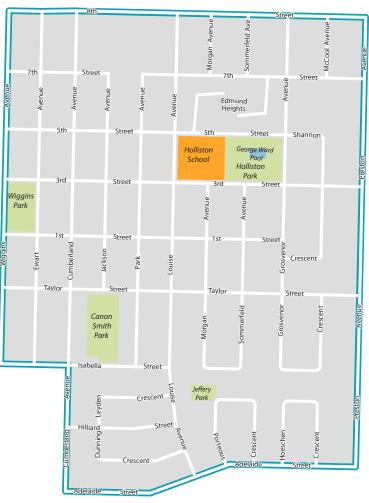
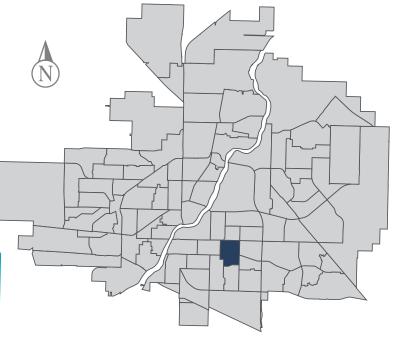
Holliston

MUNICIPAL WARD 6

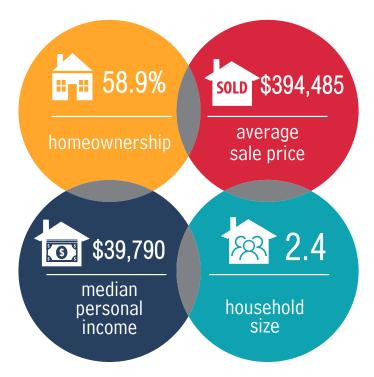


Population 4,050



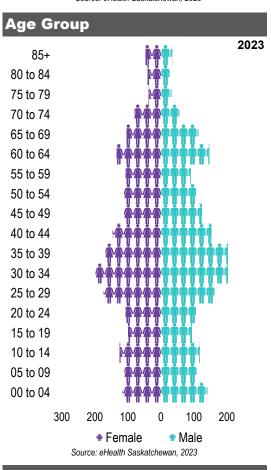


COMMUNITY QUICK FACTS



HOLLISTON

NOLY 3854 3793 3866 2020 2021 2022 2023 Source: eHealth Saskatchewan, 2023

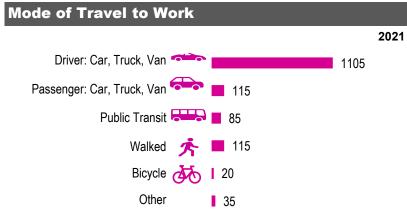


Ethnic	c Di	ver	sity

* Higher number indicates greater diversity	2021
Holliston	0.42
Saskatoon	0.46

Source: 2021 Census

Mother Tongue	
Top Languages	2021
English	2590
Tagalog (Pilipino, Filipino)	130
Punjabi (Panjabi)	45
French	65
German	55



Source: 2021 Census Long Form

Registered Vehicles				
		2021	2022	
Total (LV & PV)		3144	3710	
Per Person		0.8	0.9	
Saskatoon Per Person		0.8	0.9	
LV - light vehicles (commercial & private)	PV - private passenger vehicle		Source: SGI	

Education Level	
	2021
No Certificate/diploma/degree	110
High school certificate or equivalent	530
Apprentice/trades certificate/diploma	175
College/CEGEP/non-university cert./dipl.	265
University diploma or degree	125
Source: 2021 Census Long Form	

Postsecondary Enrolme	nt		
	2020	2021	2022
Saskatchewan Polytechnic	66	49	57
University of Saskatchewan	200	174	163

Source: Saskatchewan Polytechnic Administrative Office and University of Saskatchewan Registrar's Office

Enrolment by School

P- Saskatoon Public School	S - Greater Saskatoon Catholic School		
	2020	2021	2022
Holliston School (n)	221	206	258



Household Structure 2021 One-family households 845 Multiple-family households 15 Non-family households 565 Total one-parent families 160 Total households 1500 Household size 2.4

Source: 2021 Census

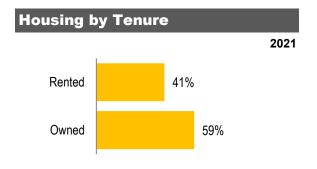
Age of Dwelling 2021 Before 1960 40% 1961-1980 46% 1981-1990 6% 3% 1991-2000 2001-2005 1% 2006-2010 1% 2011-2016 1% 2016-2021 2%

Source: 2021 Census

Housing Affordabili	ty	
Median Multiple	2021	2022
Saskatoon	3.98	3.81
Holliston	3.88	4.66
Note: Median Multiple of 3.0 & under is rated as "affordable"		

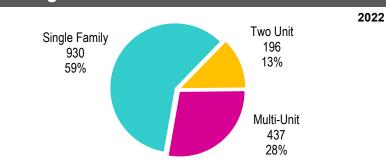
Source: City of Saskatoon, Assessment & Taxation and RBC Economics Research

Housing Costs	
	2021
Average Owner's Major Payments	\$1,288
Average Gross Rent	\$1,156
Source: 2021 Census	



Source: 2021 Census

Dwelling Unit Count



Total Dwellings 1563

Neighbourhood Area 140.7 hectares 347.7 acres

Dwelling Units per Area 11.1 per hectare 4.5 per acre

Source: City of Saskatoon, Planning & Development

Real Estate Sales				
2022	No. of Sales	Avera	ge Price	
Condo Townhouse	0	\$	-	
High Rise Apt Condo	0	\$	-	
Low Rise Apt Condo	0	\$	-	
Semi-detached	0	\$	-	
Semi-detached - two titles	1	\$	410,000	
Single Family Dwelling	51	\$	378,970	

Source: City of Saskatoon, Assessment & Taxation

Park Space		
2022	Hectares	Acres
Total Park Area	5.6	13.7
Population per Park Area	728.9	295.0

Park Type: N - Neighbourhood D - District MD - Multi-district SU- Special Use I - Industrial

Canon Smith	N	1.8	4.6
Holliston	N	2.2	5.4
Jeffery	N	0.3	8.0
Wiggins	N	1.2	2.9

Source: City of Saskatoon, Planning & Development

HOLLISTON

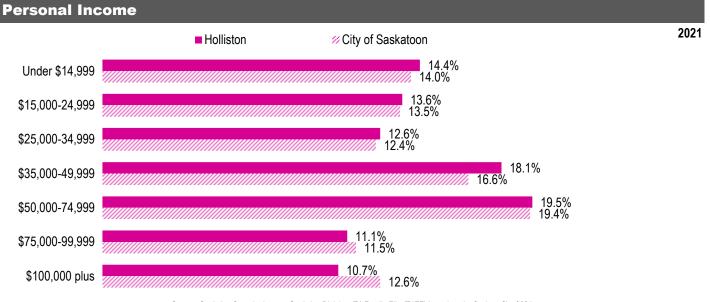
Voter 1	urn-ou	t (%)
Provincial	2007	83%
Federal	2008	58%
Civic	2009	31%
Federal	2011	63%
Provincial	2011	51%
Civic	2012	33%
Federal	2015	75%
Provincial	2016	40%
Civic	2016	34%
Federal	2019	69%
Provincial	2020	62%
Civic	2020	34%

Source: City of Saskatoon, City Clerk's office; Elections Saskatchewan; and Elections Canada

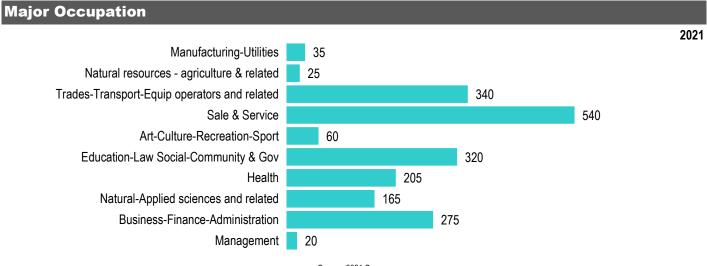
Licensed Home-Based Businesses				
	2021	2022		
Saskatoo	on 5353	5293		
Hollisto	on 89	87		
Source: City	Source: City of Saskatoon, Business License Program			

Labour Force		
		2021
	Holliston	Saskatoon
Labour Force Participation Rate	71.2%	69.7%
Economic Dependency Ratio	20.0%	19.5%
Median Total Income (personal)	\$42,350	\$43,820
Provincial Index of Median Income (base=100)	100.70	104.20
Canadian Index of Median Income (base=100)	101.70	105.20

Source: Statistics Canada, Income Statistics Division, T1 Family File (T1FF) based on the final tax file, 2021



Source: Statistics Canada, Income Statistics Division, T1 Family File (T1FF) based on the final tax file, 2021



Source: 2021 Census