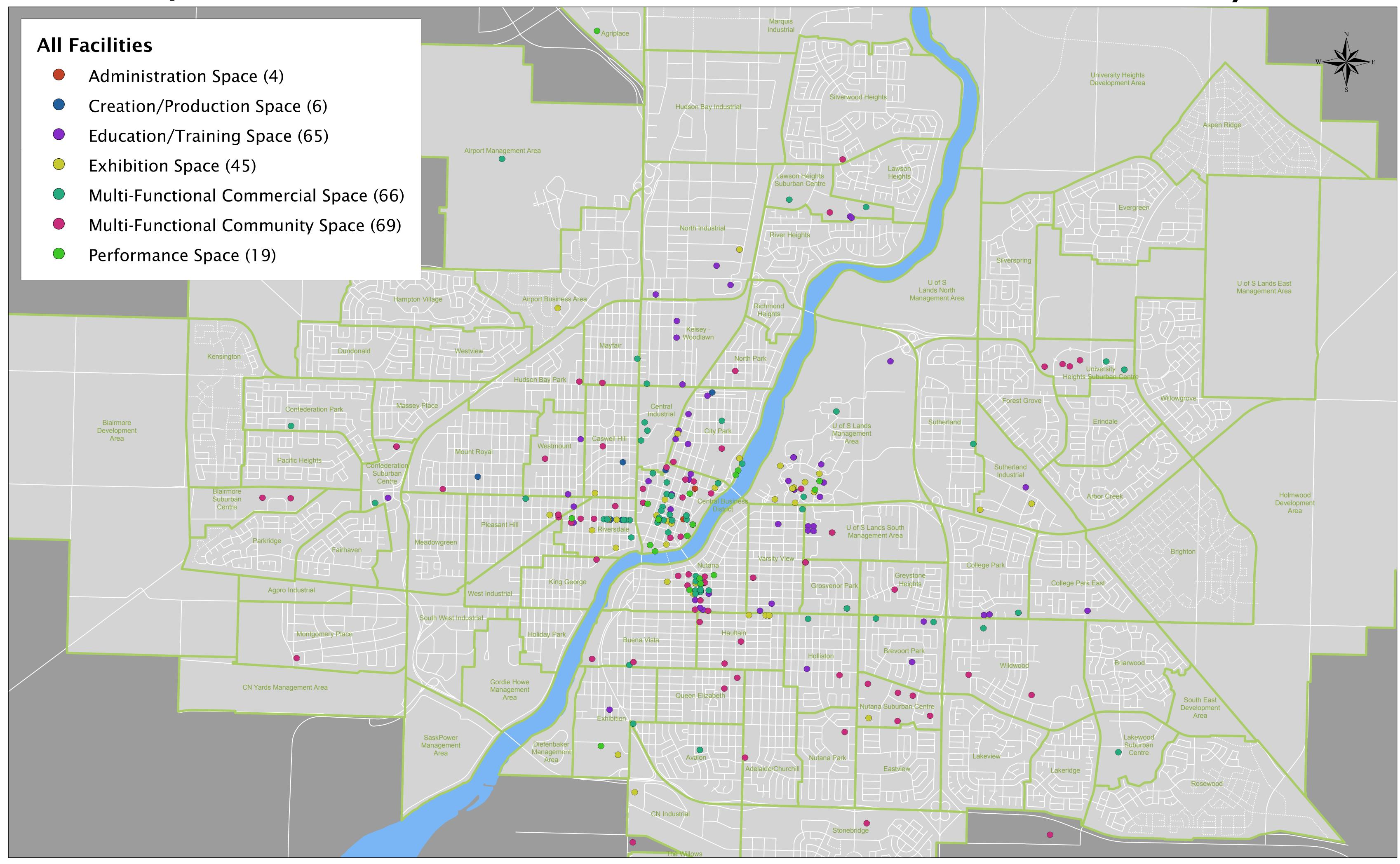


Facility Function

City of Saskatoon Planning & Development





Facility Function

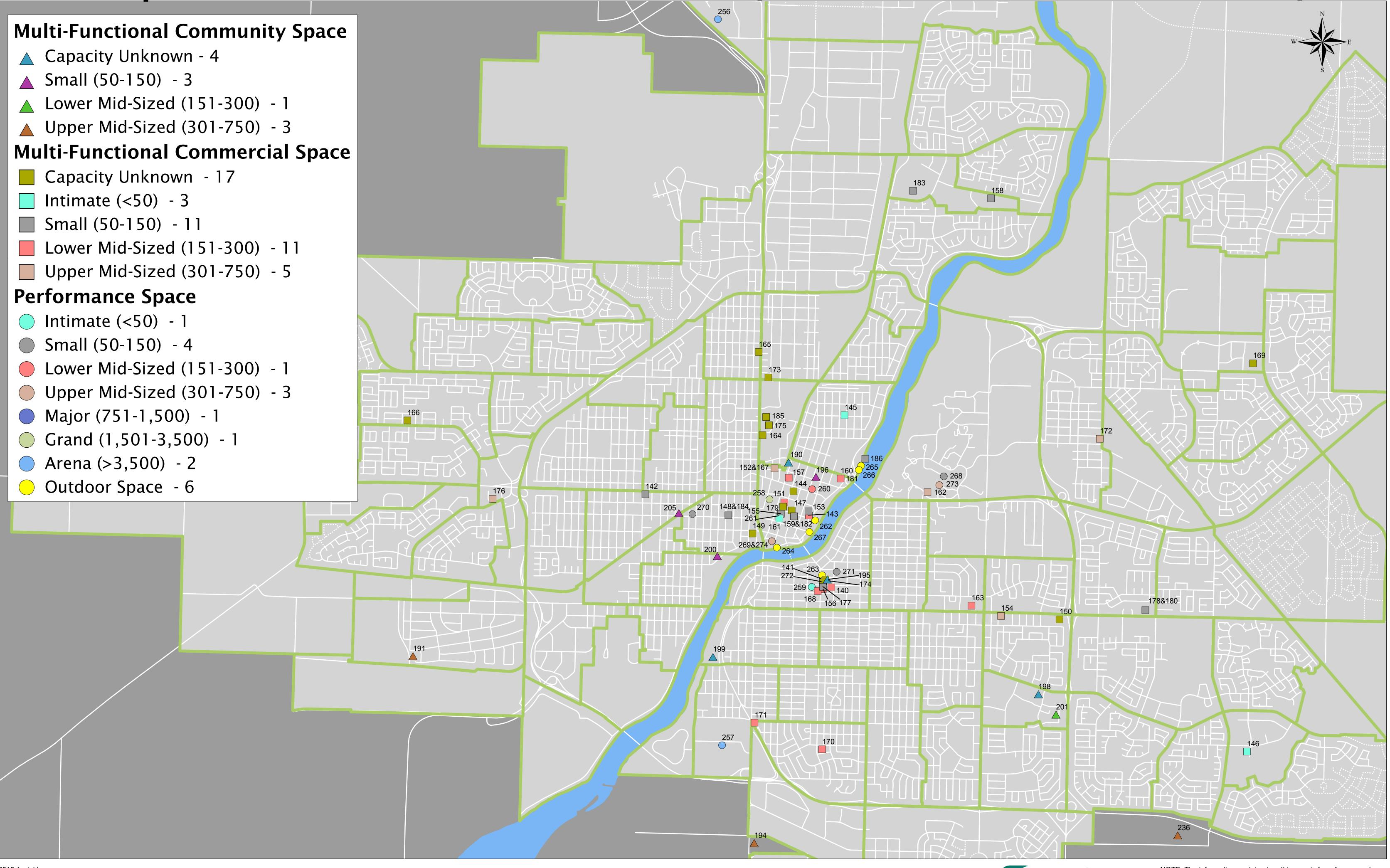
City of Saskatoon Planning & Development



2013 Aerial Image November 2014 N:\Planning\ESRI\Requests\City_planning\ Cultural_Mapping_Project_2014y\Cultural_Mapping.mxd

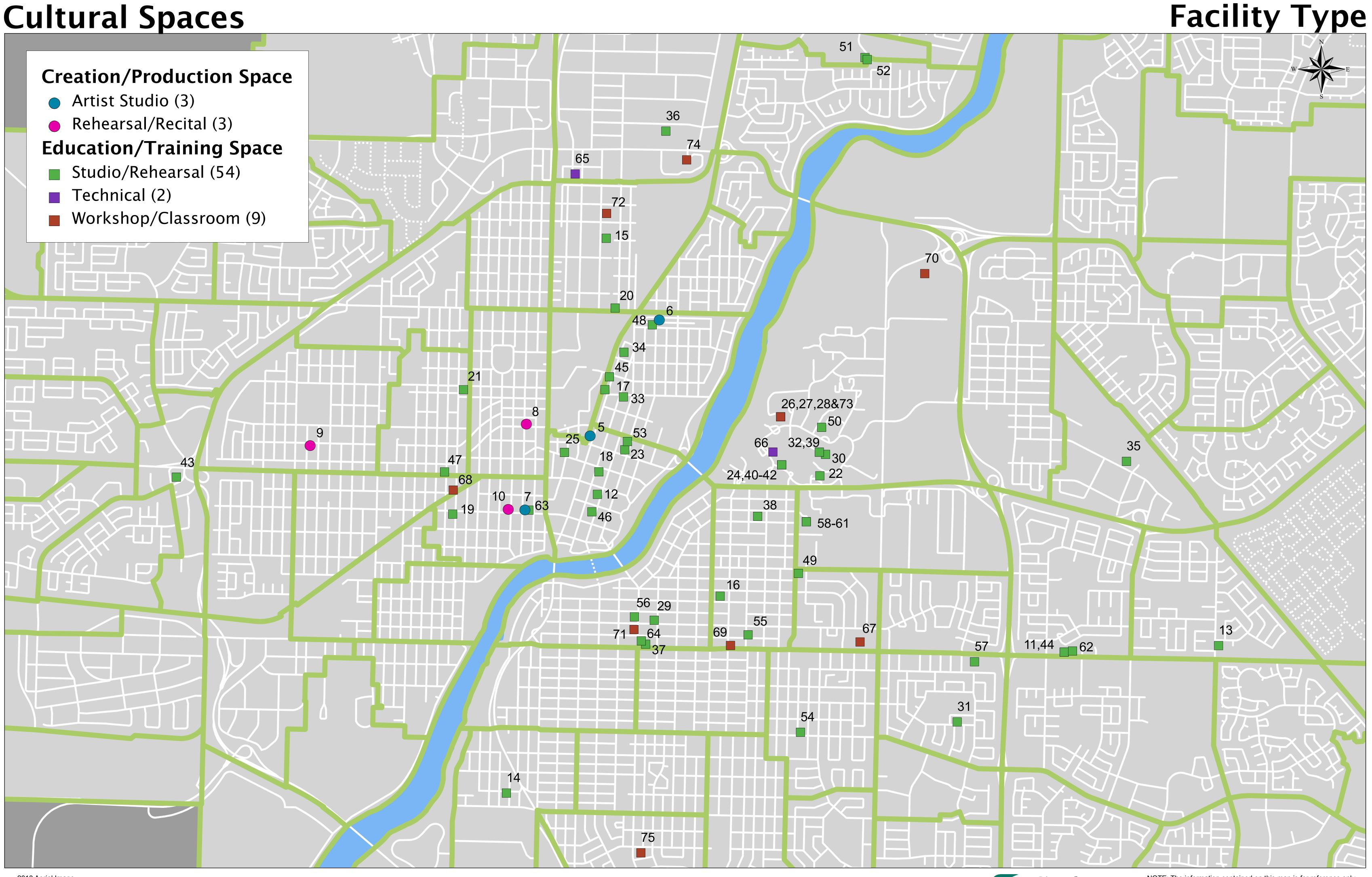
Facility Function





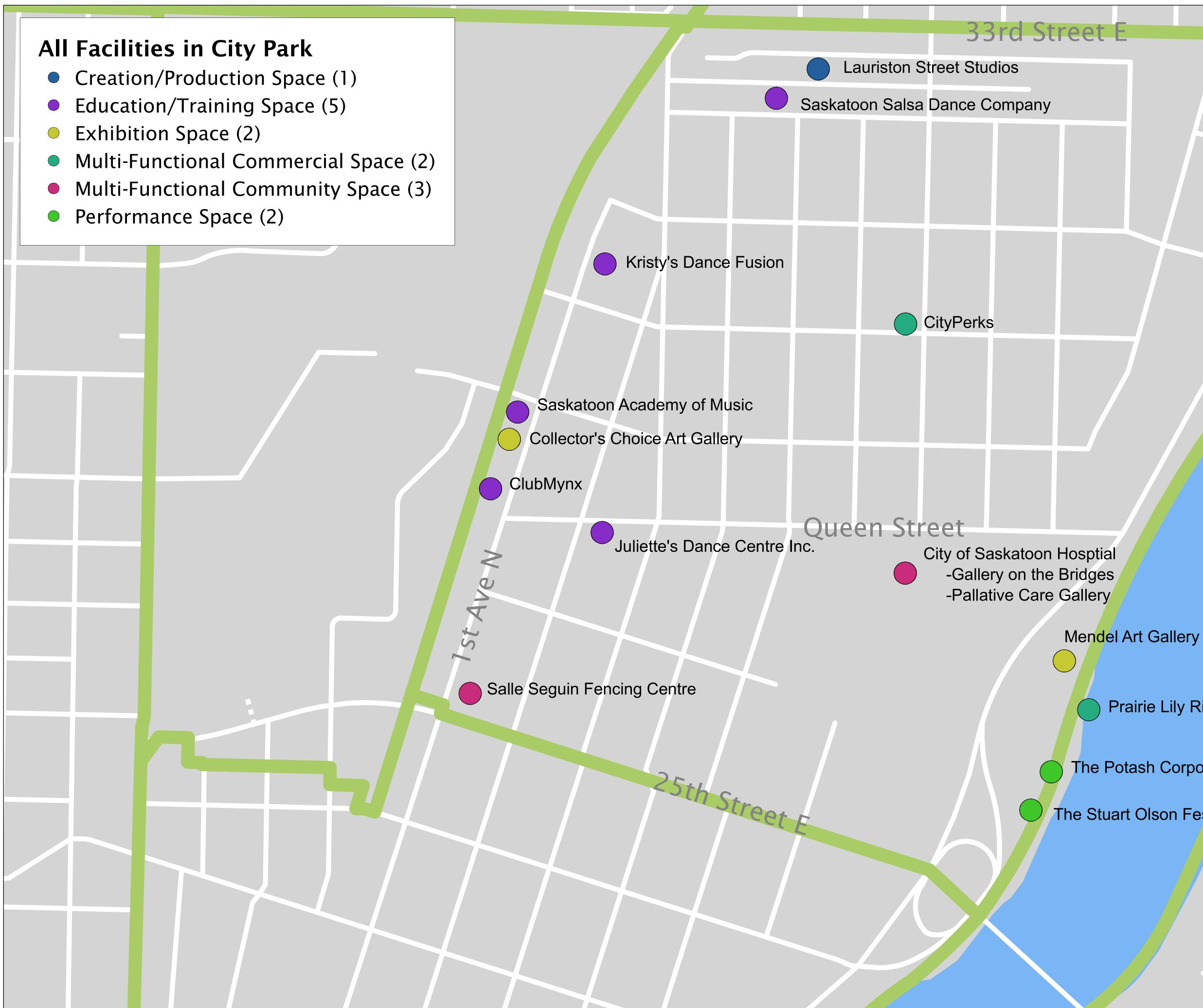
Community, Commercial and Performance Spaces





2013 Aerial Image November 2014 N:\Planning\ESRI\Requests\City_planning\ Cultural_Mapping_Project_2014y\Cultural_Mapping.mxd

City of Saskatoon Planning & Development



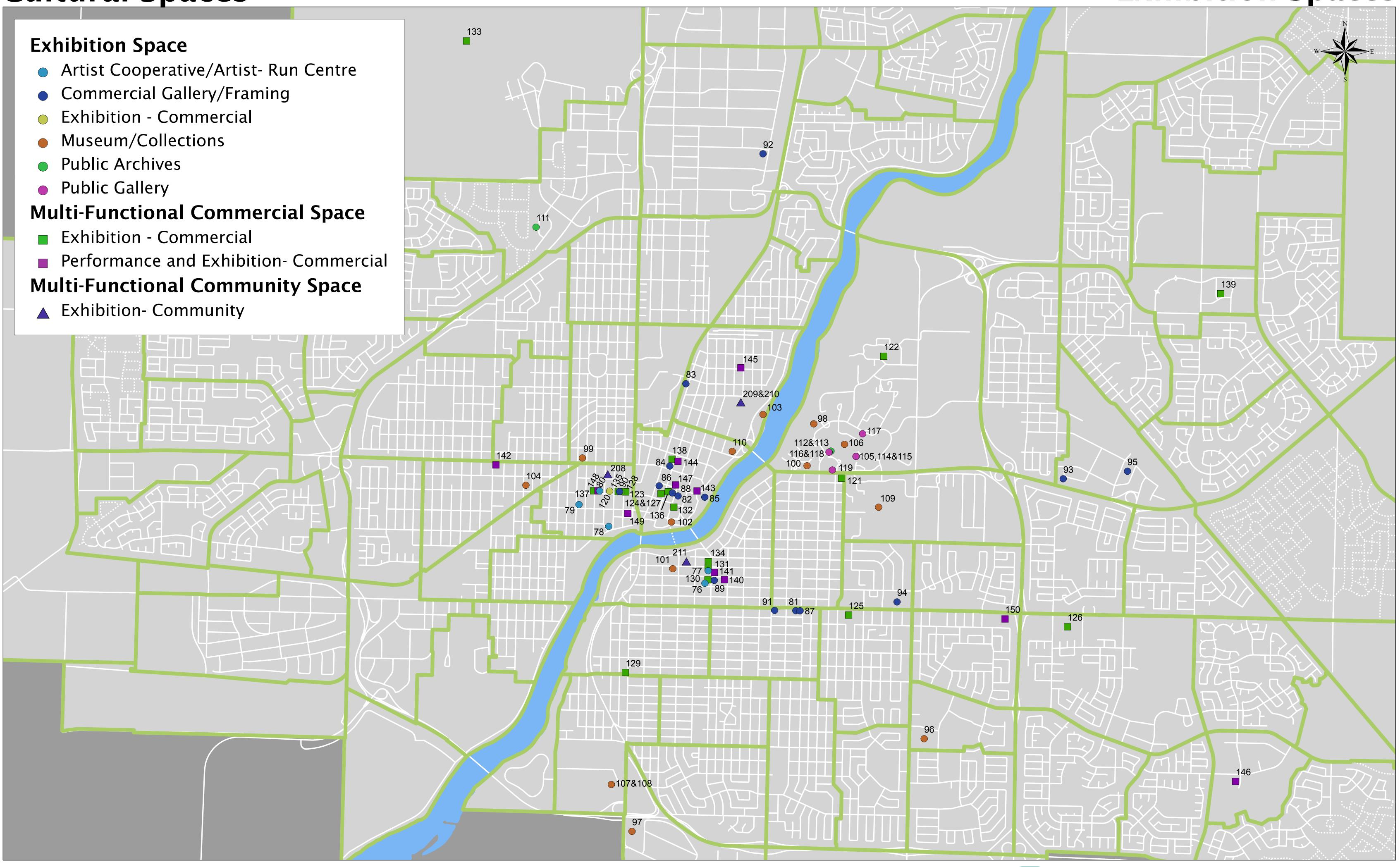
Facility Function

Prairie Lily Riverboat

The Potash Corporation Community Stage

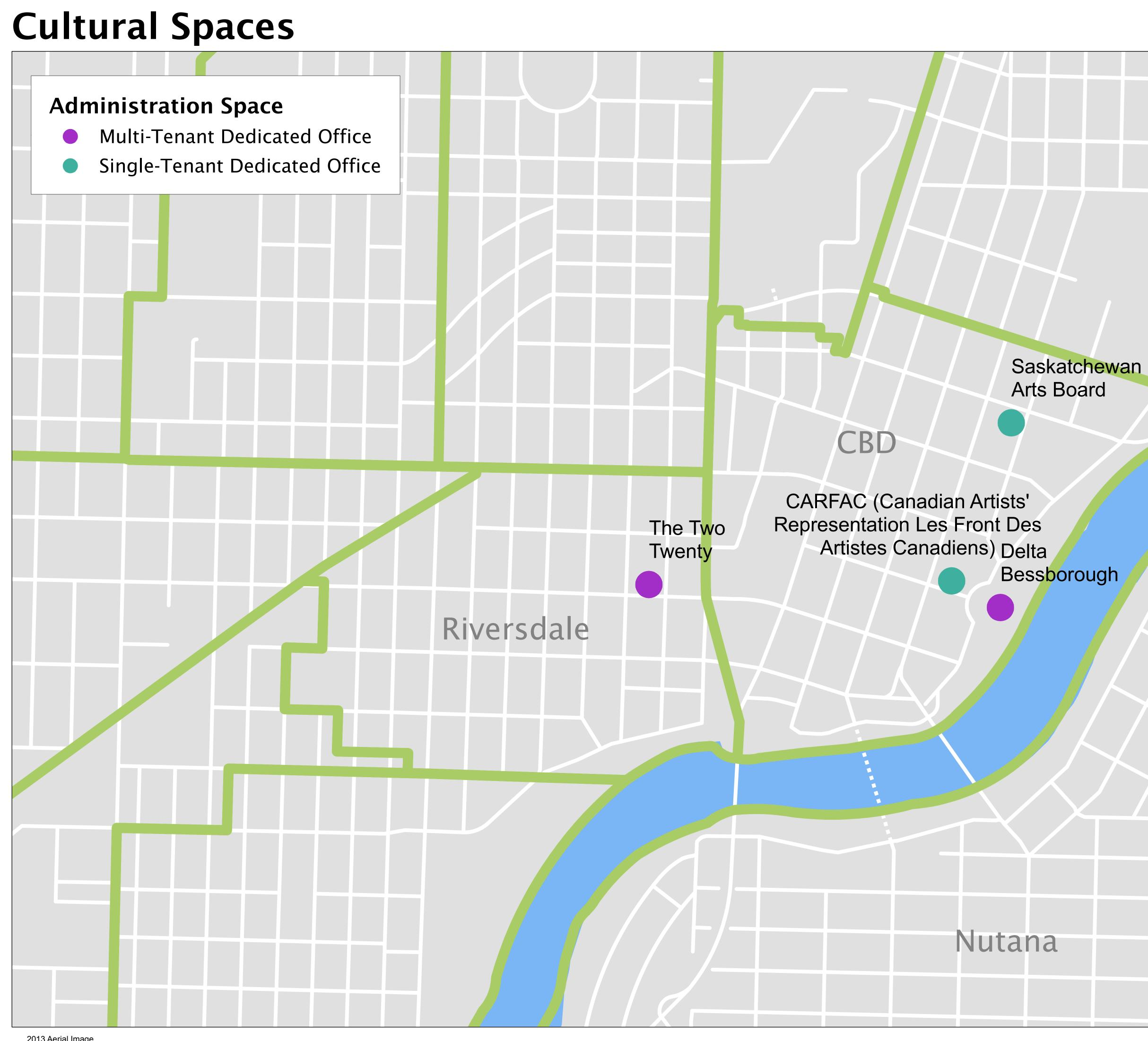
The Stuart Olson Festival Main Stage





Exhibition Spaces

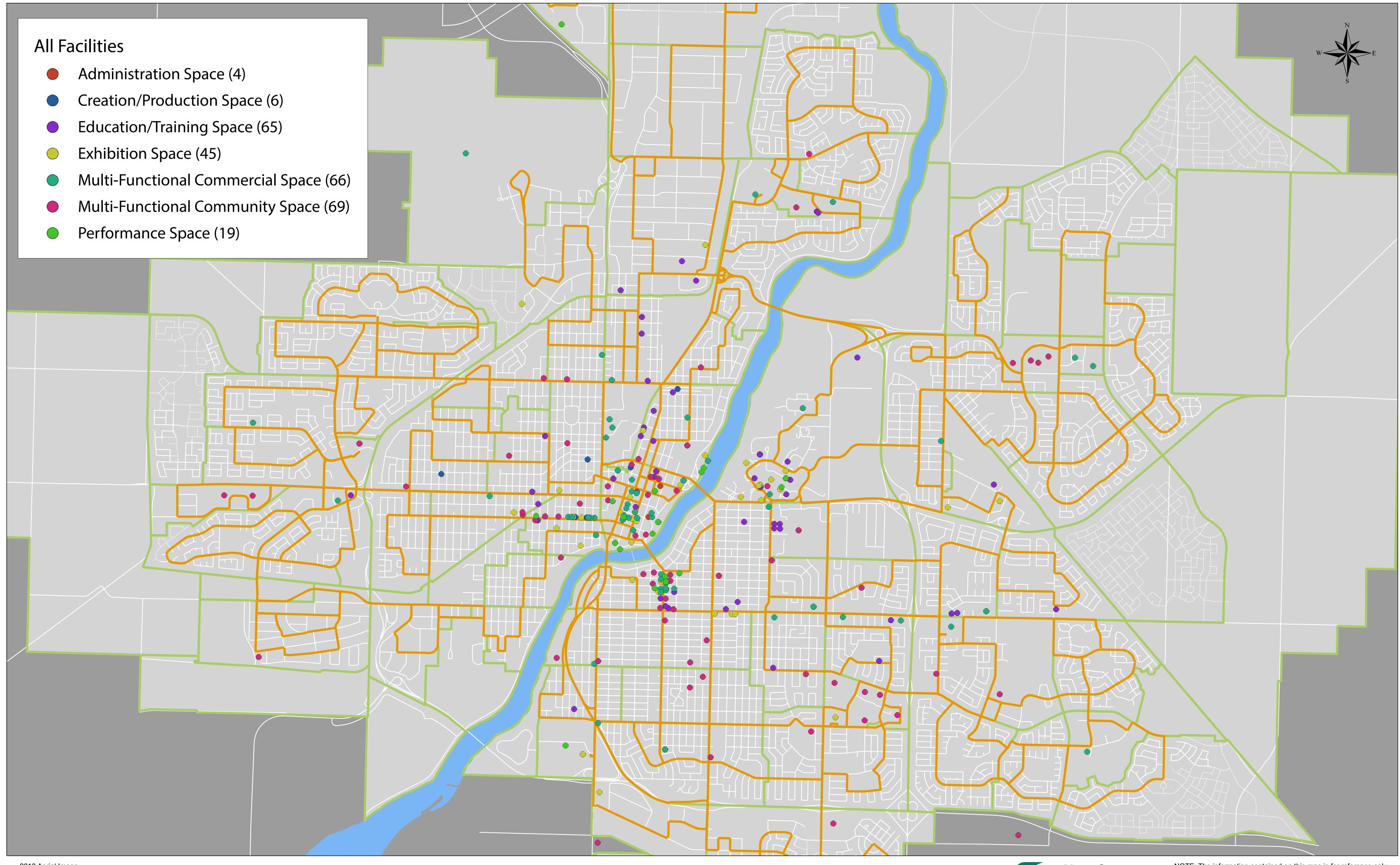




2013 Aerial Image November 2014 N:\Planning\ESRI\Requests\City_planning\ Cultural_Mapping_Project_2014y\Cultural_Mapping.mxd

Facility Type

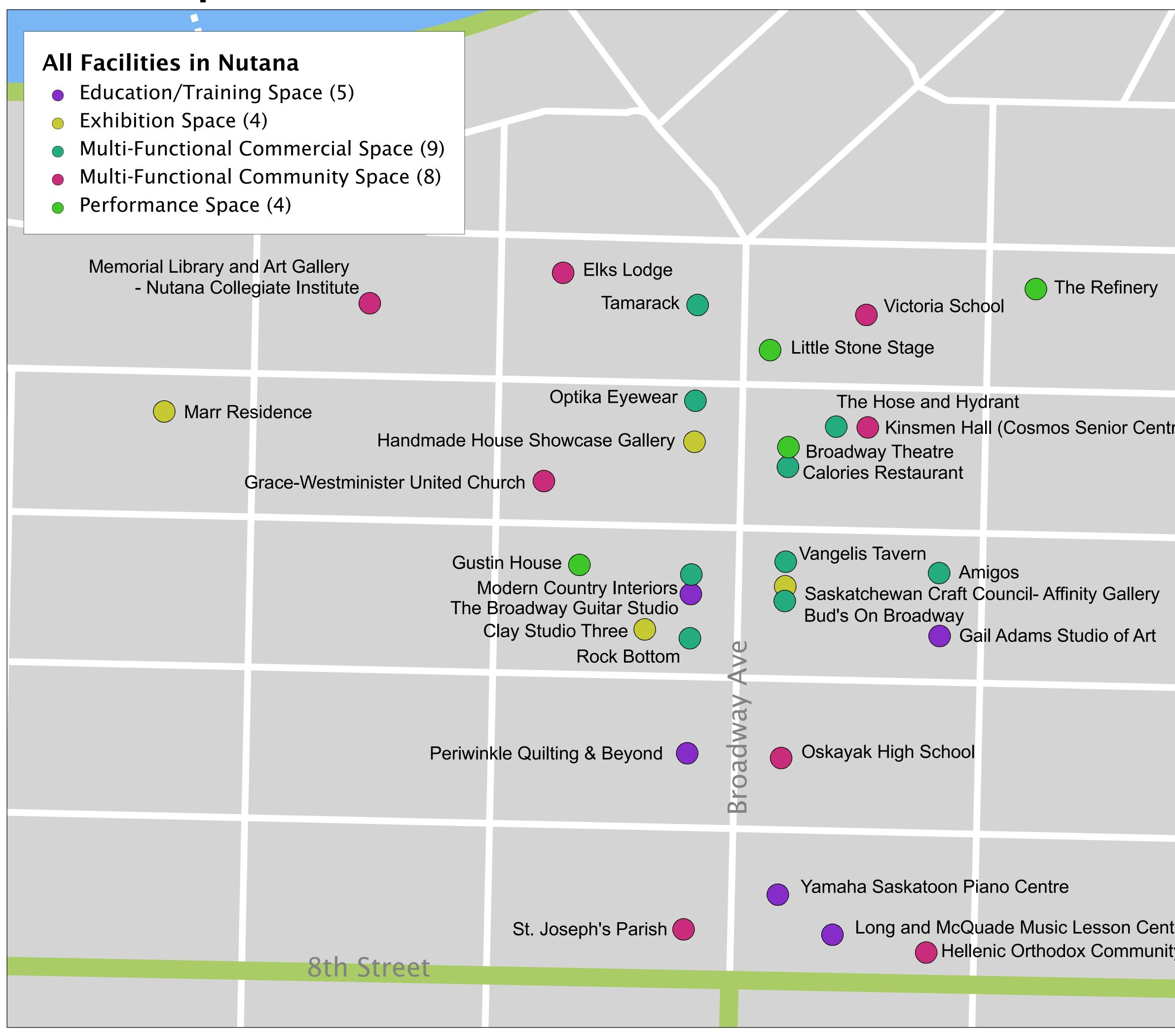






Facility Function (with Bus Routes)

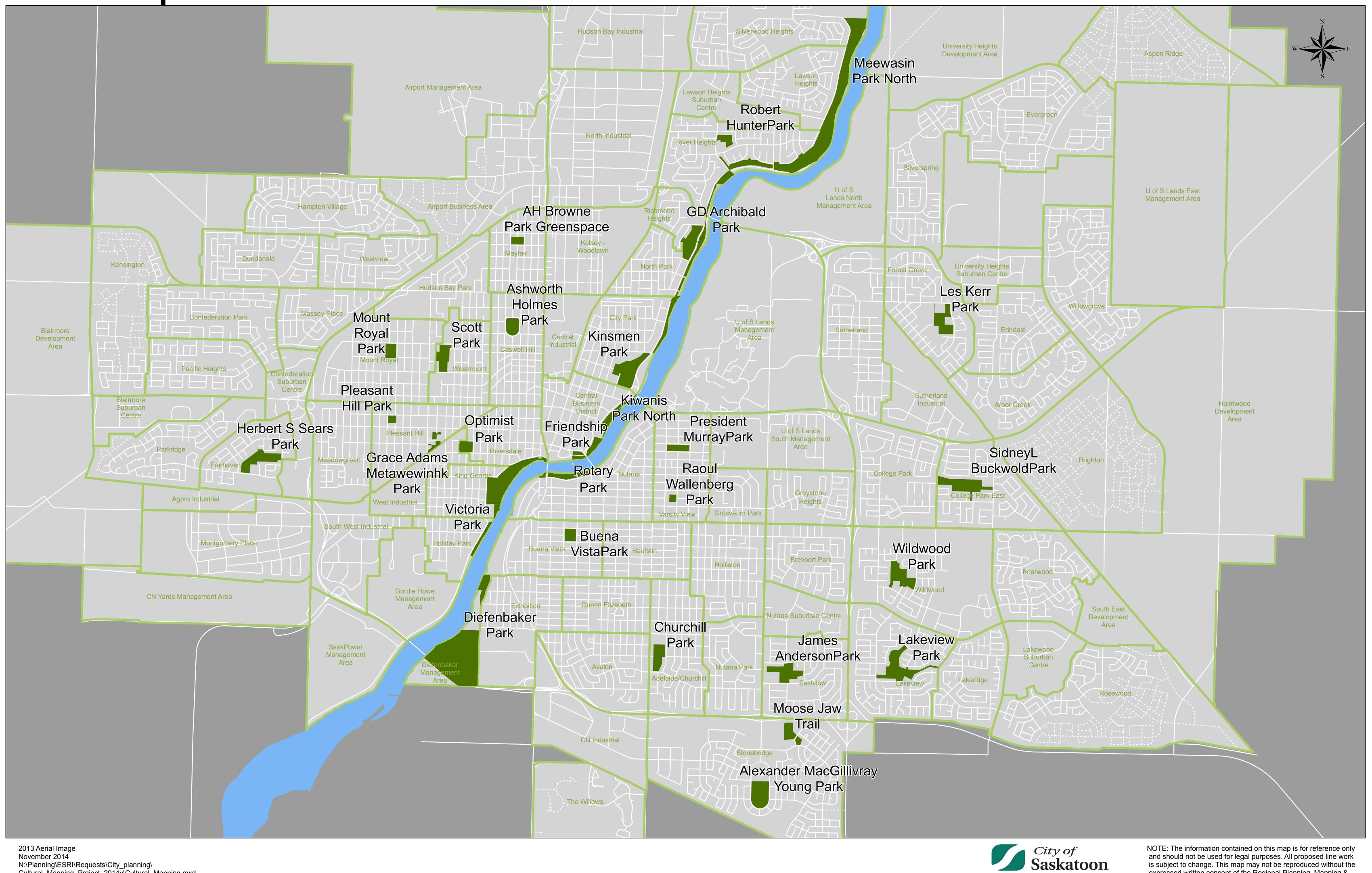




Facility Function

		W V E	
re)			
			ז
tre ty of K	oimisis Tis Theotokou of Saska	atoon	
	8th Street		





November 2014 N:\Planning\ESRI\Requests\City_planning\ Cultural_Mapping_Project_2014y\Cultural_Mapping.mxd



NOTE: The information contained on this map is for reference only and should not be used for legal purposes. All proposed line work is subject to change. This map may not be reproduced without the expressed written consent of the Regional Planning, Mapping & Research Section.

Planning & Development

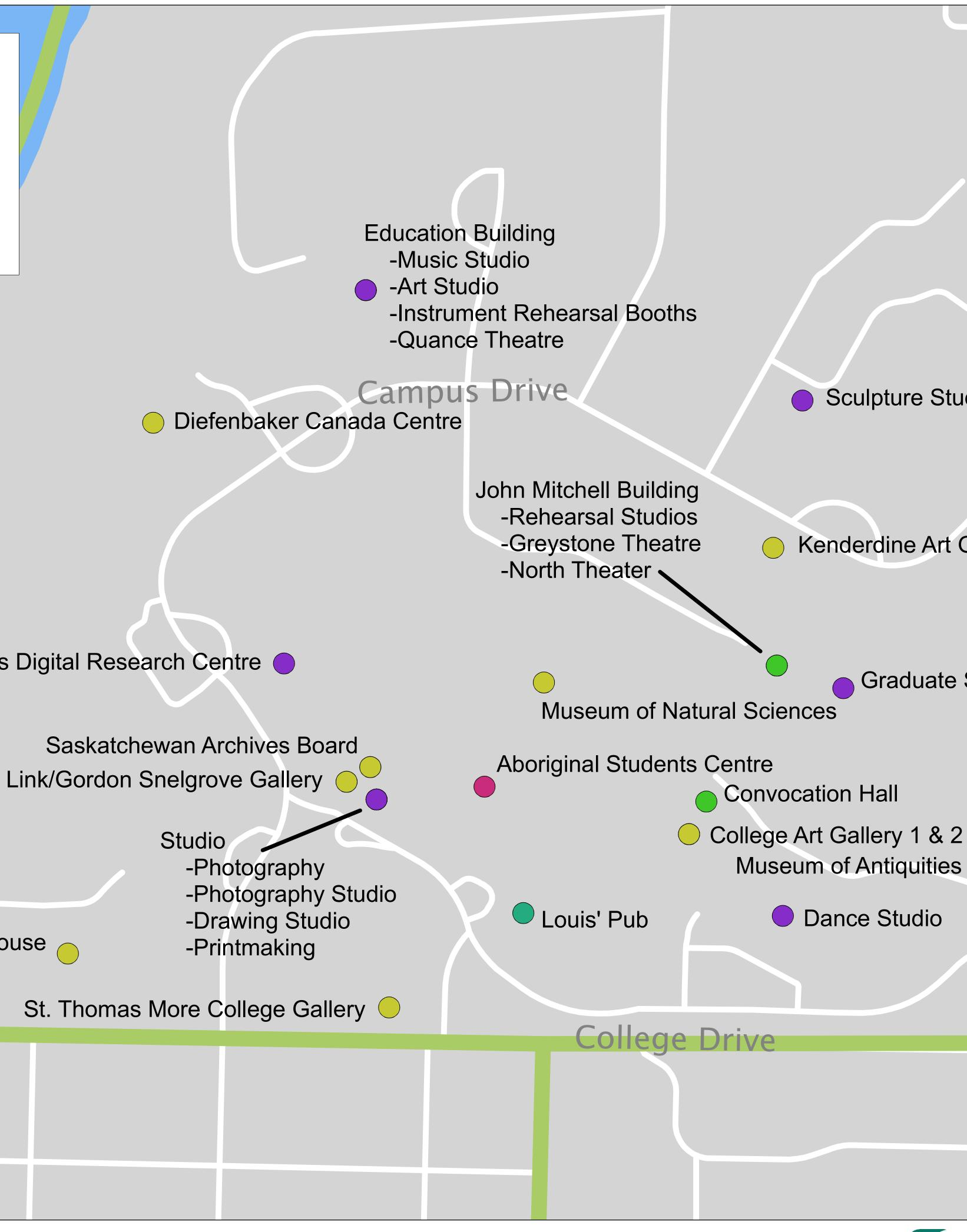
All Facilities at the University

- Education/Training Space (14)
- Exhibition Space (12)
- Multi-Functional Commercial Space (1)
- Multi-Functional Community Space (1)
- Performance Space (2)

The Humanities and Fine Arts Digital Research Centre

Little Stone School House

2013 Aerial Image November 2014 N:\Planning\ESRI\Requests\City_planning\ Cultural_Mapping_Project_2014y\Cultural_Mapping.mxd



Facility Function

Sculpture Studio

Kenderdine Art Gallery

Graduate Studios

