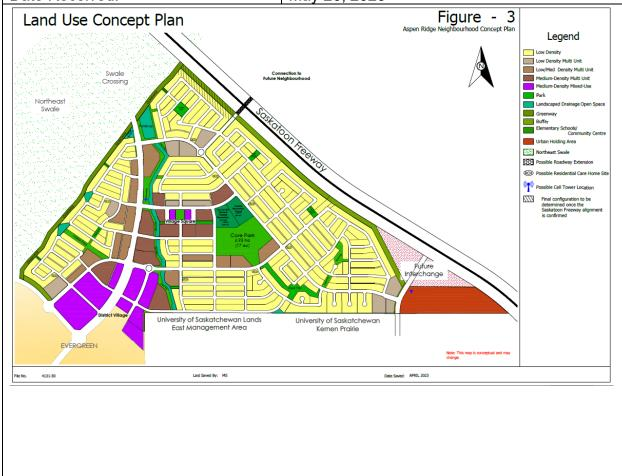
Table of Contents

1.	Concept Plan Amendments:	2
2.	Rezoning Applications:	4
3.	Subdivision Applications:	7
4.	Condominium Applications:	22
5.	Discretionary Use Applications:	23



1. Concept Plan Amendments:

Application No:	PL4131-041-001
Address/Location:	Aspen Ridge
Applicant:	Saskatoon Land
Legal Description:	N/A
Purpose of Amendment:	Minor Concept Plan Amendment affecting
	North East corner
Neighbourhood:	Aspen Ridge
Date Received:	May 26, 2023





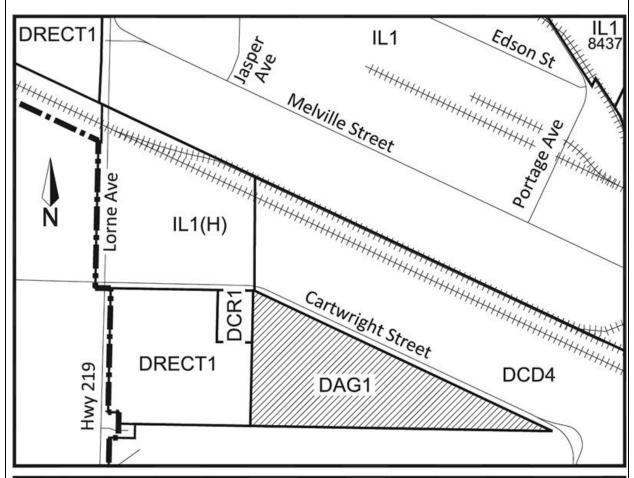
A 1. (. A)	
Application No:	Z12/23
Applicant:	Saskatoon Land
Legal Description:	Parcel W, Plan 102193534 & Parcel R, Plan
	102408320
Neighbourhood:	Kensington
Purpose of Amendment:	Minor Concept Plan Amendment in
	conjunction with rezoning to facilitate the
	development of apartment-style dwelling
	groups.
Existing Land Use Designation:	Multi Unit (Group Townhouse) & Multi Unit
c c	(Stacked Group Townhouse)
Proposed Land Use	Multi Unit Medium Density (Apartment Style)
Designation:	, (. 4
Date Received:	June 6, 2023
	S. Lies
	PROPOSED KENSINGTON
	PROPOSED
	PROPOSED KENSINGTON NEIGHBOURHOOD CONCEPT PLAN & AMENDMENT AREA SINGLE FAMILY DETACHED
	PROPOSED KENSINGTON NEIGHBOURHOOD CONCEPT PLAN & AMENDMENT AREA SINGLE FAMILY DETACHED (RESIDENTIAL CARE HOME)
	PROPOSED KENSINGTON NEIGHBOURHOOD CONCEPT PLAN & AMENDMENT AREA SINGLE FAMILY DETACHED SINGLE FAMILY DETACHED
	PROPOSED KENSINGTON NEIGHBOURHOOD CONCEPT PLAN & AMENDMENT AREA SINGLE FAMILY DETACHED (RESIDENTIAL CARE HOME) ST MULTI UNIT
	PROPOSED KENSINGTON NEIGHBOURHOOD CONCEPT PLAN & AMENDMENT AREA SINGLE FAMILY DETACHED (RESIDENTIAL CARE HOME) ST MULTI UNIT (STEET TOWNHOUSE) MULTI UNIT
	PROPOSED KENSINGTON NEIGHBOURHOOD CONCEPT PLAN & AMENDMENT AREA SINGLE FAMILY DETACHED (RESIDENTIAL CARE HOME) MULTI UNIT (STREET TOWNHOUSE) MULTI UNIT (GROUP TOWNHOUSE) MULTI UNIT MULTI UNIT (GROUP TOWNHOUSE)
	PROPOSED KENSINGTON NEIGHBOURHOOD CONCEPT PLAN & AMENDMENT AREA SINGLE FAMILY DETACHED (RESIDENTIAL CARE HOME) ST MULTI UNIT (GROUP TOWNHOUSE) MULTI UNIT (GROUP TOWNHOUSE) MULTI UNIT (GROUP TOWNHOUSE) MULTI UNIT (GRACED GROUP TOWNHOUSE) MULTI UNIT MEDIUM DENSITY (APARTMENT STYLE) MIXED USE
	PROPOSED KENSINGTON NEIGHBOURHOOD CONCEPT PLAN & AMENDMENT AREA SINGLE FAMILY DETACHED (RESIDENTIAL CARE HOME) ST MULTI UNIT (GROUP TOWNHOUSE) MULTI UNIT (GROUP TOWNHOUSE) MULTI UNIT (GROUP TOWNHOUSE) MULTI UNIT (GROUP TOWNHOUSE) MULTI UNIT (APARTMENT STYLE)
	PROPOSED KENSINGTON NEIGHBOURHOOD CONCEPT PLAN & AMENDMENT AREA SINGLE FAMILY DETACHED (RESIDENTIAL CARE HOME) MULTI UNIT (STREET TOWNHOUSE) MULTI UNIT (GROUP TOWNHOUSE) MULTI UNIT (GROUP TOWNHOUSE) MULTI UNIT (GRACKED GROUP TOWNHOUSE) MULTI UNIT (MULTI UNIT MEDIUM DENSITY (APARTMENT STYLE) MIXED USE (COMMIRES/INST) COMMERCIAL POTENTIAL SCHOOL SITE
	PROPOSED KENSINGTON NEIGHBOURHOOD CONCEPT PLAN & AMENDMENT AREA SINGLE FAMILY DETACHED (RESIDENTIAL CARE HOME) ST MULTI UNIT (GREET TOWNHOUSE) MULTI UNIT (GREET OWNHOUSE) MULTI UNIT (GROUP TOWNHOUSE) MULTI UNIT (GROUP TOWNHOUSE) MULTI UNIT (GROUP TOWNHOUSE) MULTI UNIT MEDIUM DENSITY (APARTMENT STYLE) MIXED USE (COMMRESINST) COMMERCIAL POTENTIAL SCHOOL SITE MUNICIPAL RESERVE
	PROPOSED KENSINGTON NEIGHBOURHOOD CONCEPT PLAN & AMENDMENT AREA SINGLE FAMILY DETACHED (RESIDENTIAL CARE HOME) MULTI UNIT (STREET TOWNHOUSE) MULTI UNIT (GROUP TOWNHOUSE) MULTI UNIT (GRACKED GROUP TOWNHOUSE) MULTI UNIT (APARTMENT STYLE) MIXED USE (COMMRESINST) COMMERCIAL POTENTIAL SCHOOL SITE
	PROPOSED KENSINGTON NEIGHBOURHOOD CONCEPT PLAN & AMENDMENT AREA SINGLE FAMILY DETACHED (RESIDENTIAL CARE HOME) ST MULTI UNIT (GREET TOWNHOUSE) MULTI UNIT (GREET TOWNHOUSE) MULTI UNIT (GROUP TOWNHOUSE) MULTI UNIT (GROUP TOWNHOUSE) MULTI UNIT MEDIUM DENSITY (APARTMENT STYLE) MIXED USE (COMMIRESINST) COMMERCIAL POTENTIAL SCHOOL SITE MUNICIPAL RESERVE STORM WATER PARCEL

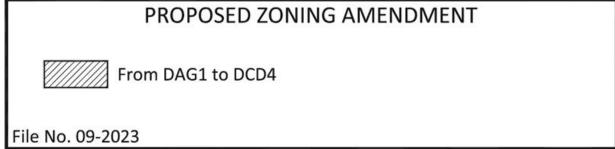
City of Saskatoon
N/Planning/MAPPING/Concept Plans/Kensington/Amendments/CPA_021_07/CPA_021_07_report.dwg



2. Rezoning Applications:

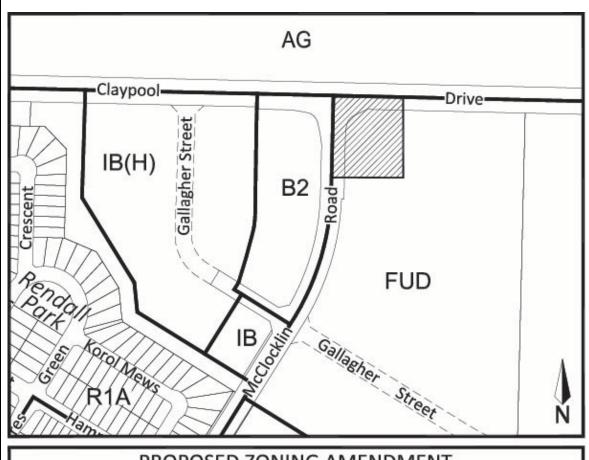
Application No:	Z9/23
Applicant:	Dream Development Ltd.
Civic Address:	184 Cartwright Street
Legal Description:	Block A, Plan 101456197
Neighbourhood:	Willows
Existing Zoning:	DCD4
Proposed Zoning:	DCD4
Proposed Use:	Residential & Commercial
Date Received:	December 9, 2022

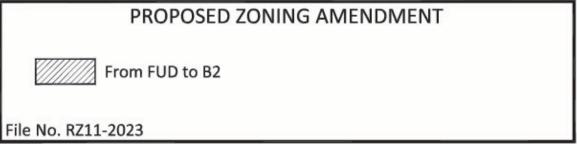






Application No:	Z11/23
Applicant:	Dream Asset Management Corp.
Civic Address:	N/A
Legal Description:	Part of NE ¼ Section 06, Twp 37, Rge 5,
	W3M Ext. 12
Neighbourhood:	Airport Business Area
Existing Zoning:	FUD
Proposed Zoning:	B2
Proposed Use:	Commercial
Date Received:	June 5, 2023





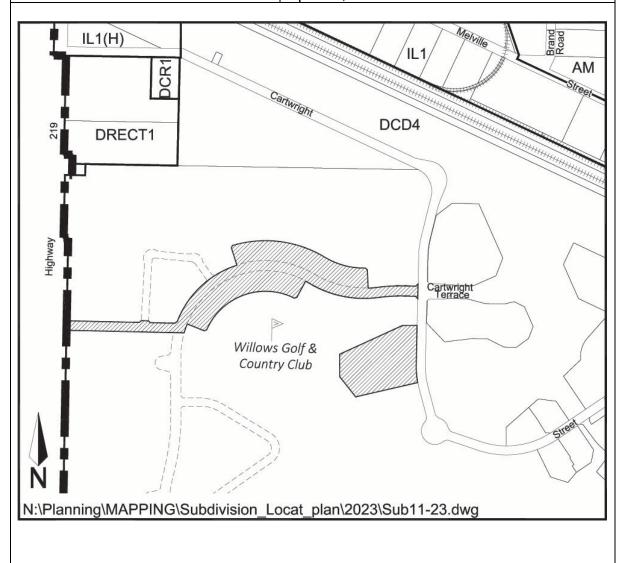


Application No:	Z12/23	
Applicant:	Saskatoon Land	
Civic Address:	N/A	
Legal Description:	Parcel W, Plan 102193534 & Parcel R, Plan	
	102408320	
Neighbourhood:	Kensington	
Existing Zoning:	RMTN & RMTN1	
Proposed Zoning:	RM3	
Proposed Use:	Residential	
Date Received:	June 6, 2023	
FUD RMTN	Mahoney Park	
DRODOSED ZONING AMENDMENT		
PROPOSED ZONING AMENDMENT		
From RMTN to RM3 From R1A to RM3		
From RMTN1 to RM3		
File No. RZ12-2023		



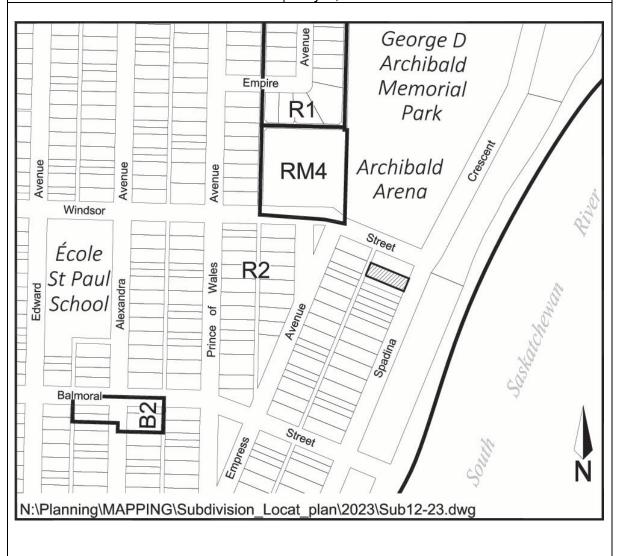
3. Subdivision Applications:

Application No:	4300-11-23
Applicant:	Dream Asset Management Corp.
Civic Address:	N/A
Legal Description:	Parcel B, Plan 101456209; Parcel BB, Plan
	101717658; SE 9-36-05-W3M, SW 9-36-05-
	W3M
Neighbourhood:	The Willows
Zoning Designation:	DCD4
Proposed Use:	To create 29 residential lots and two multi-
	unit residential lots (Approx. 3 ha of multi-
	unit)
Date Received:	April 27, 2023





Application No:	4300-12-23
Applicant:	Dustin and Haley Bartsch
Civic Address:	1529 Spadina Crescent East
Legal Description:	Lot 19, Block 4, Plan No. G4947
Neighbourhood:	North Park
Zoning Designation:	R2
Proposed Use:	To create two residential sites from one
	existing
Date Received:	May 5, 2023



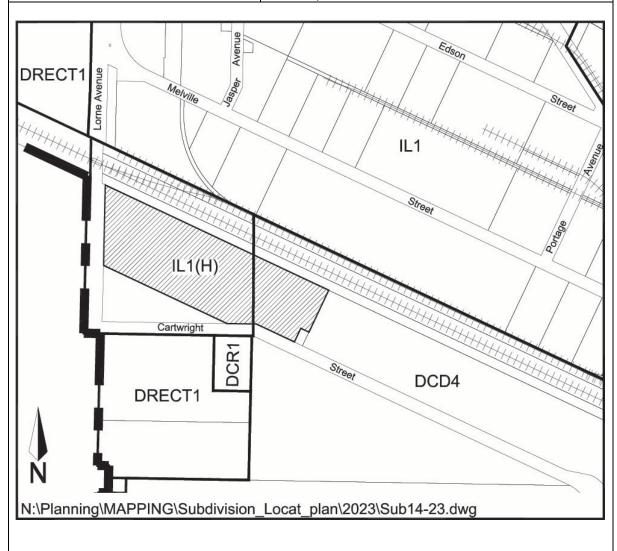


Application No:	4300-13-23	
Applicant:	Wellsco Holdings Inc.	
Civic Address:	1137 and 1141 Seventh Street East	
egal Description:	Lot 2 and 4, Block 20, Plan No. I2414; L 54, Block 20, Plan No. 101456973; Lot	
Latinialis accordence of	Block 20, Plan No. 101456995	
leighbourhood:	Haultain R2	
Zoning Designation: Proposed Use:	To create three residential sites from tw	
Toposed Ose.	existing	U
Date Received:	June 8, 2023	
ale i tesentes.	round of 2020	
9th		
901	Street	
enne	B Mun M1	4
⋖ □	M1	· +
8th	Street	
7th Street	Avenue	
Gueet		
Weking No.	Munroe	
W	7th Street	
6th Street	Cairns Cairns Cairns	4

N:\Planning\MAPPING\Subdivision_Locat_plan\2023\Sub13-23.dwg

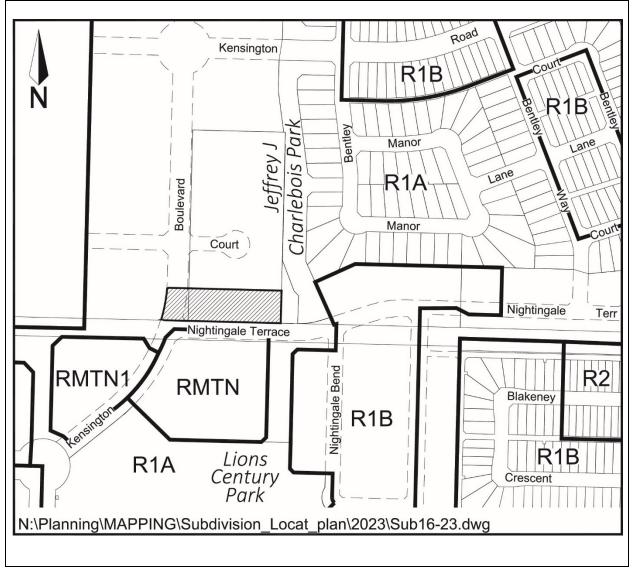


Application No:	4300-14-23
Applicant:	Dream Asset Management Corp.
Civic Address:	382 Cartwright Street
Legal Description:	Parcel AA, Plan No. 96S04102
Neighbourhood:	CN Industrial
Zoning Designation:	IL1(H)
Proposed Use:	To create two commercial/industrial parcel
-	(approx. 4.4 ha in size)
Date Received:	June 9, 2023



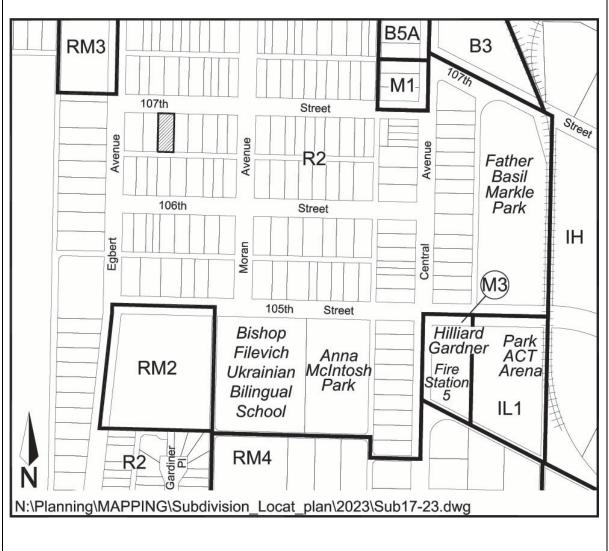


Application No:	4300-16-23
Applicant:	Lakhwinder Singh Multani and Launch
	Equities Corp.
Civic Address:	N/A
Legal Description:	Block A, Plan No. 98SA07550 & LS3-02-37-
	06-3
Neighbourhood:	Kensington
Zoning Designation:	R1
Proposed Use:	To create ten residential lots
Date Received:	June 26, 2023



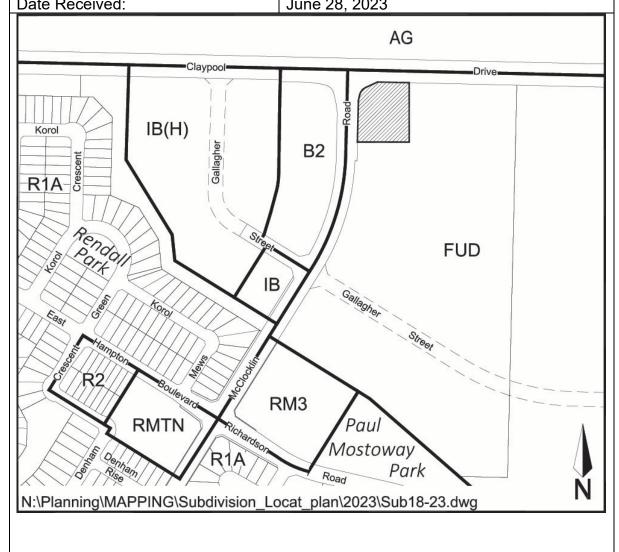


Application No:	4300-17-23
Applicant:	CK Homes
Civic Address:	129 107 th Street West
Legal Description:	Lots 25 and 26, Block 4, Plan G122 (tie-
	coded)
Neighbourhood:	Sutherland
Zoning Designation:	R2
Proposed Use:	To create two residential sites from one
	existing
Date Received:	June 28, 2023





Application No:	4300-18-23
Applicant:	Dream Asset Management Corp.
Civic Address:	2155 McClocklin Road
Legal Description:	NE 06-37-05-W3M
Neighbourhood:	Hampton Business Park
Zoning Designation:	FUD
Proposed Use:	To create one commercial parcel (approx.
	0.56 ha in size)
Date Received:	lung 28, 2023





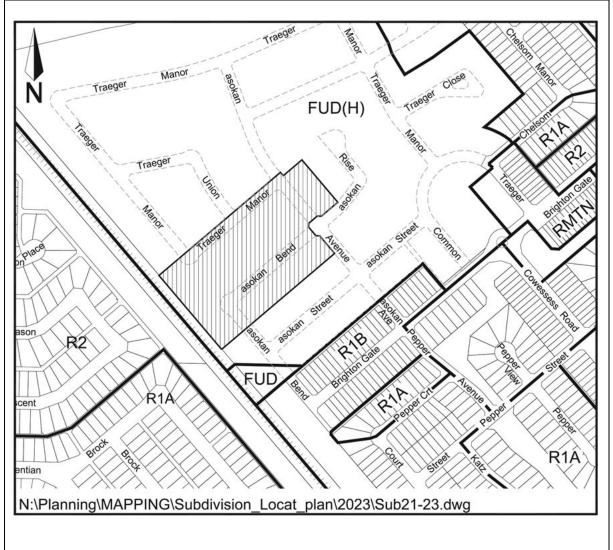
Application No:		4300-19-23		
Applicant: 101113657 Saskatchewan Ltd.				
Civic Address:		2502 Dawes Avenue		
Legal Description:		Plan No. 102359	684	
Neighbourhood:		Vest Industrial		
Zoning Designation:	oning Designation: IL1			
Proposed Use:		sion of commerci		
		ange units and c	<u>reate one ad</u>	ditional
Date Received:	July 13	, 2023		
N	IL1		H Avenue W	
1	1th	Street-		
Drive	Dawes Avenue			×
Ø		Dudley	Street	
Circle				Φ
Dinley	set Schulde	IL1		Avenue
Due	\		Street	
	<i>Y</i>			
N:\Planning\MAPPING\Subdiv	/			



A P C N	1,000,00
Application No:	4300-20-23
Applicant:	Dream Asset Management Corp.
Civic Address:	4005 Brighton Circle
Legal Description:	Block 112, Plan No. 102208373
Neighbourhood:	Brighton
Zoning Designation:	DCD8
Proposed Use:	To create a site to accommodate multiple
D (D)	unit dwellings
Date Received:	July 13, 2023
Prairie Lily Park Second Prairie Lily Park Second RIA RIA Represent REP	FUD Aconton Brighton R2 Brighton RMTN FUD Aconton Brighton Circle

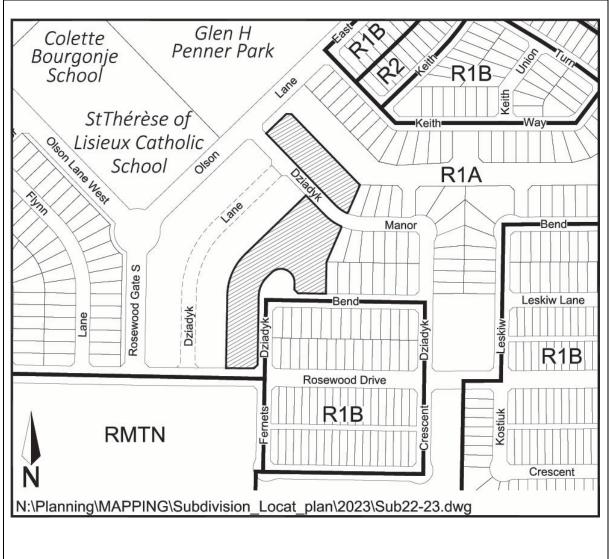


Application No:	4300-21-23
Applicant:	Dream Asset Management Corp.
Civic Address:	N/A
Legal Description:	Parcel M3, Plan No. 102343979
Neighbourhood:	Brighton
Zoning Designation:	FUD & FUD(H)
Proposed Use:	To create 56 residential lots
Date Received:	July 21, 2023



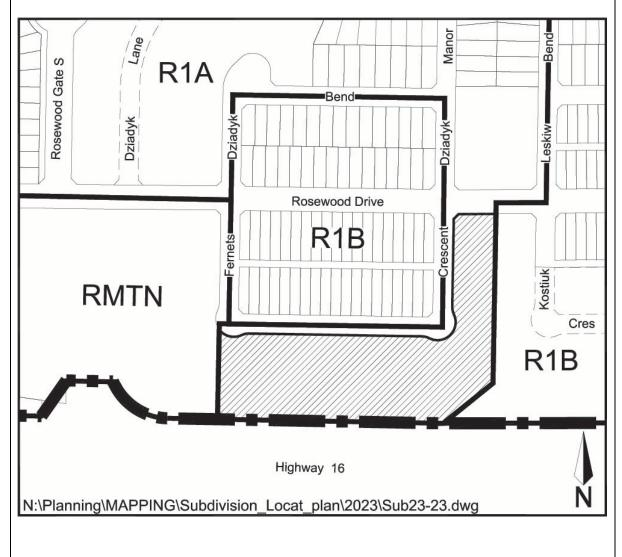


Application No:	4300-22-23
Applicant:	Boychuk Investments Ltd.
Civic Address:	N/A
Legal Description:	Parcel W, Plan No. 102382545
Neighbourhood:	Rosewood
Zoning Designation:	R1A
Proposed Use:	To create 26 residential lots
Date Received:	July 24, 2023



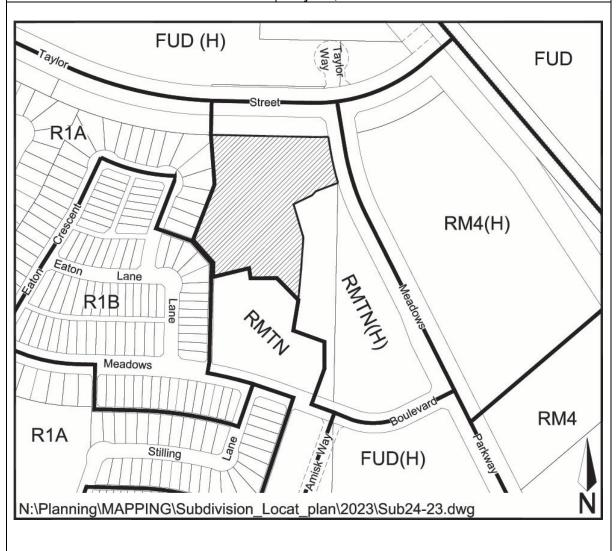


Application No:	4300-23-23
Applicant:	Boychuk Investments Ltd.
Civic Address:	N/A
Legal Description:	Parcel W, Plan No. 102382545
Neighbourhood:	Rosewood
Zoning Designation:	R1A
Proposed Use:	To create 25 residential lots
Date Received:	July 24, 2023



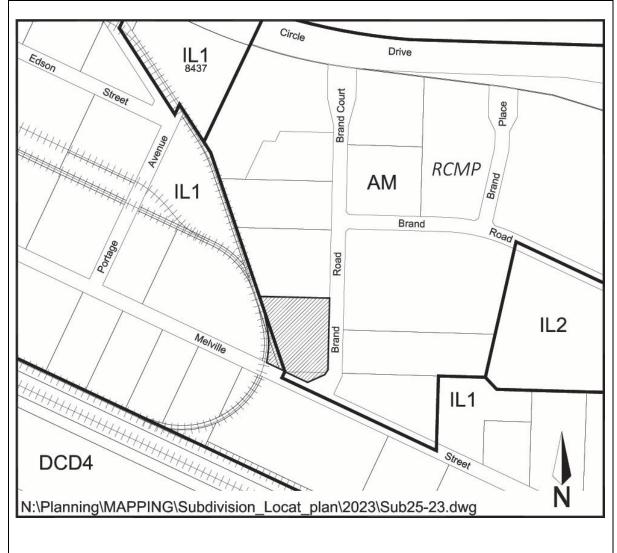


Application No:	4300-24-23
Applicant:	Meadows SK Development Inc.
Civic Address:	N/A
Legal Description:	NW 17-36-04-W3M
Neighbourhood:	Rosewood
Zoning Designation:	RMTN(H)
Proposed Use:	To create a multi-unit residential parcel
	(approx. 1.8 ha. In size)
Date Received:	July 27, 2023



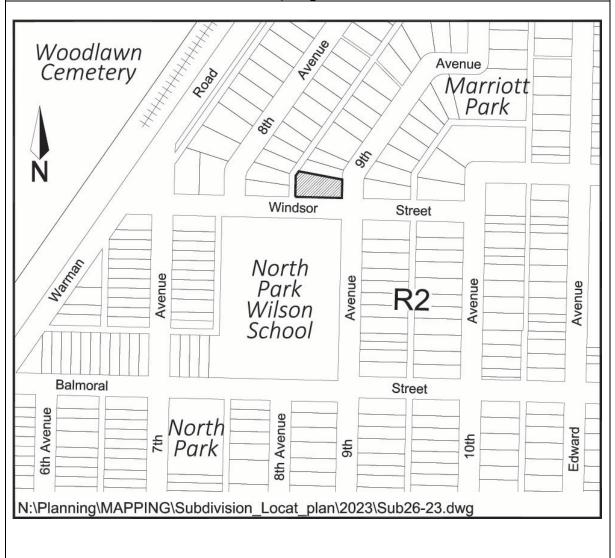


Application No:	4300-25-23
Applicant:	First Line Properties Ltd.
Civic Address:	717 Brand Road
Legal Description:	Lot 13, Block 428, Plan No. 01SA03393; Lot
	4, Block 535, Plan No. 81S36059; Lot 5,
	Block 535, Plan No. 66S18566; St/L 3, Ian
	89S45506, SE 16-36-05-W3M, SX1, Plan
	No. 101899907
Neighbourhood:	CN Industrial
Zoning Designation:	AM
Proposed Use:	To expand one commercial site
Date Received:	August 1, 2023





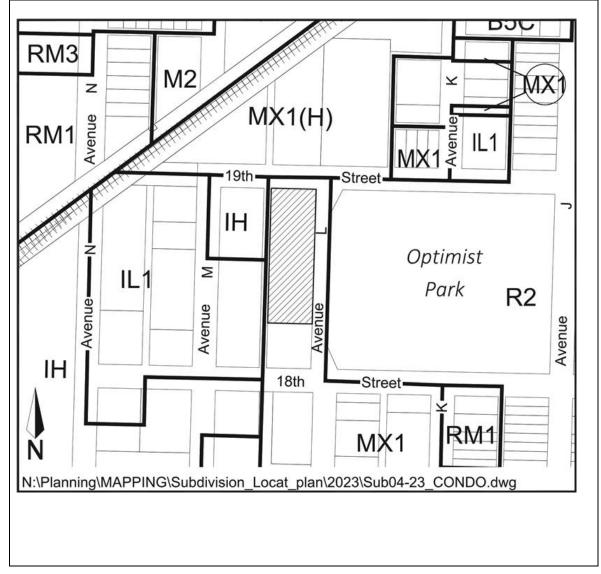
Application No:	4300-26-23
Applicant:	Corina Lee Farbacher
Civic Address:	1601 Ninth Avenue North
Legal Description:	Lot 20, Block 273, Plan No. G929
Neighbourhood:	North Park
Zoning Designation:	R2
Proposed Use:	To create two residential sites from one
	existing
Date Received:	August 3, 2023





4. Condominium Applications:

Application No:	4132-4-23
Applicant:	Avenue L Holdings Inc.
Civic Address:	401 Avenue L South
Zoning Designation:	MX1
Legal Description:	Condo Plan 102399239
Neighbourhood:	West Industrial
Proposed Use:	Dwelling Group – Multi-Unit
Date Received:	April 30, 2023



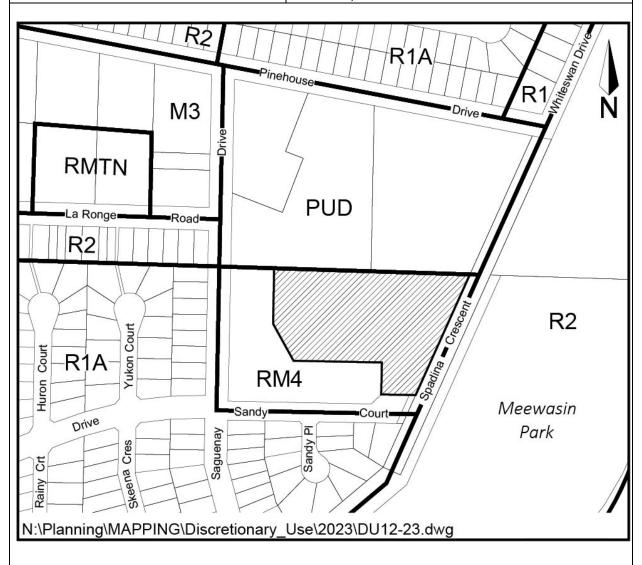


5. <u>Discretionary Use Applications</u>:

Application No:	D11/23		
Applicant:	Landry Klapwi	jk	
Civic Address:	639 Sixth Stre		
Legal Description:	Lot 25, Block 2	28, Plan G103	
Neighbourhood:	Haultain		
Zoning Designation:	R2		
Proposed Use:	Short Term Re	ental Property	
Date Received:	May 3, 2023		
B5B(AC2)			
	8th	Street	
M1 B2		RM3	
7th		Street	
Avenue	Avenue	R2	Avenue
6th			
		Street	
Broadway	Dufferin		Lansdowne
5th		Street	/
		Street	
N:\Planning\MAPPING\Discretionar	v Use\2023\DU1	1-23.dwa	N
	<u>,</u>		



Application No:	D12/23	
Applicant:	Manuela Updike	
Civic Address:	1005, 145 Sandy Court	
Legal Description:	Condo Pl. 83S0609	
Neighbourhood:	River Heights	
Zoning Designation:	RM4	
Proposed Use:	Short Term Rental Property	
Date Received:	June 29, 2023	





Application No:	D13/23
Applicant:	Maria Montessori Preschool Inc.
Civic Address:	2221 Hanselman Court
Legal Description:	Lot J, Block 789, Plan 77S21768
Neighbourhood:	Airport Business Area
Zoning Designation:	IL1
Proposed Use:	Daycare (90)
Date Received:	July 28, 2023

