







BOUNDARY ALTERATION

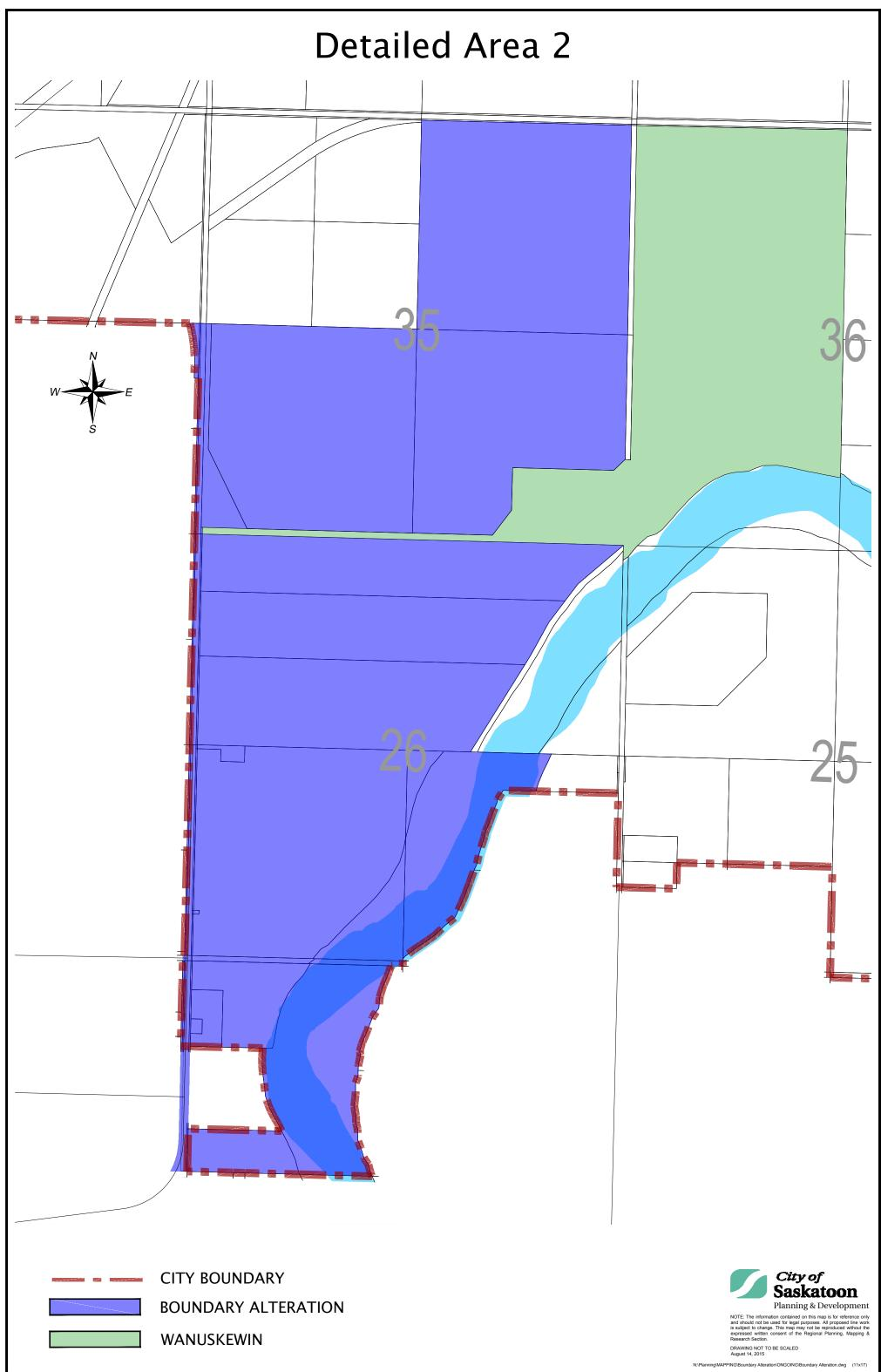


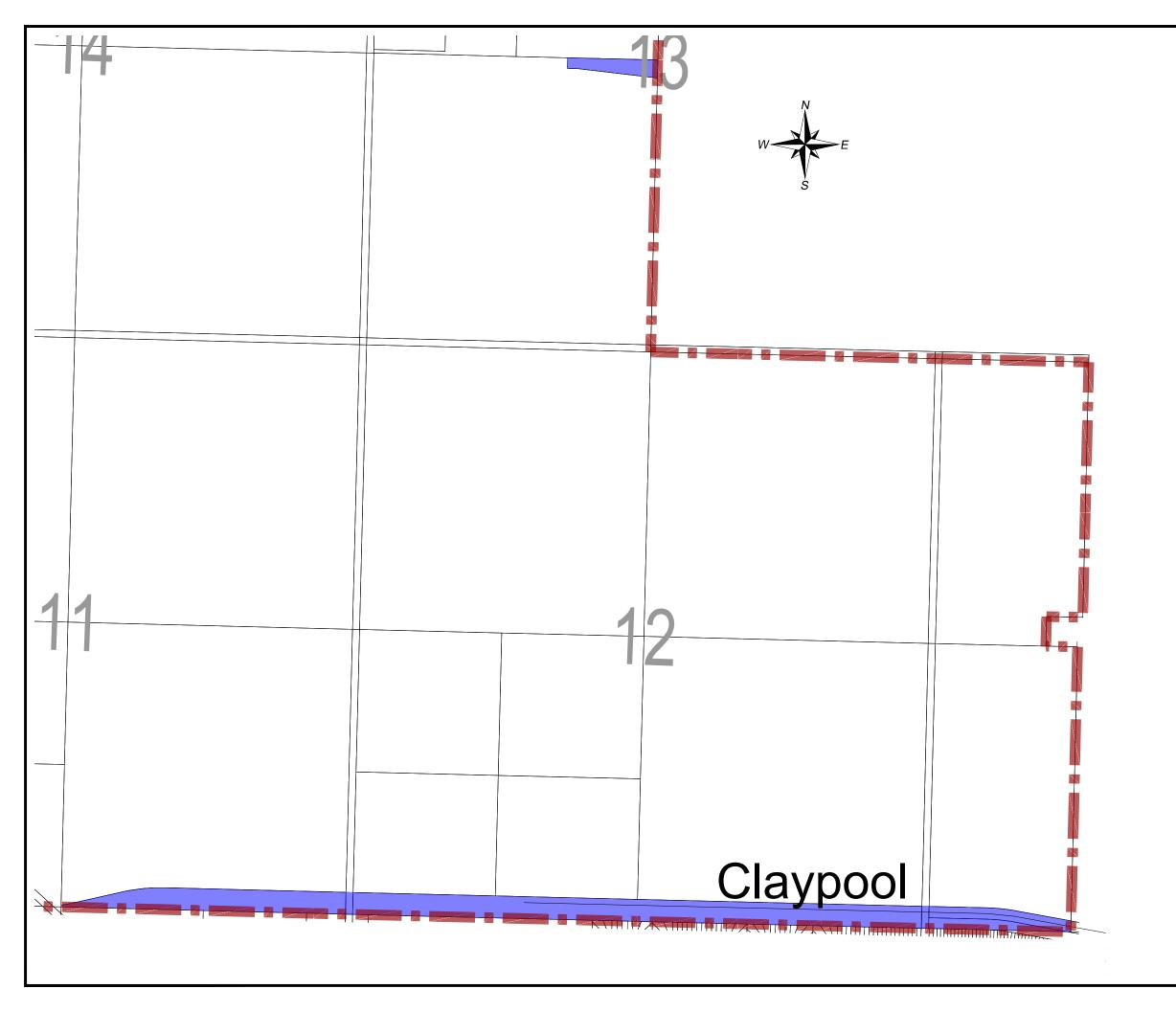
Planning & Development

NOTE: The information contained on this map is for reference only and should not be used for legal purposes. All proposed line work is subject to change. This map may not be reproduced without the expressed within consent of the Regional Planning, Mapping & Research Section.

DRAWING NOT TO BE SCALED August 14, 2015

N:\Planning\MAPPING\Boundary Alteration\ONGOING\Boundary Alteration.dwg (11x17)





Detailed Area 3

CITY BOUNDARY

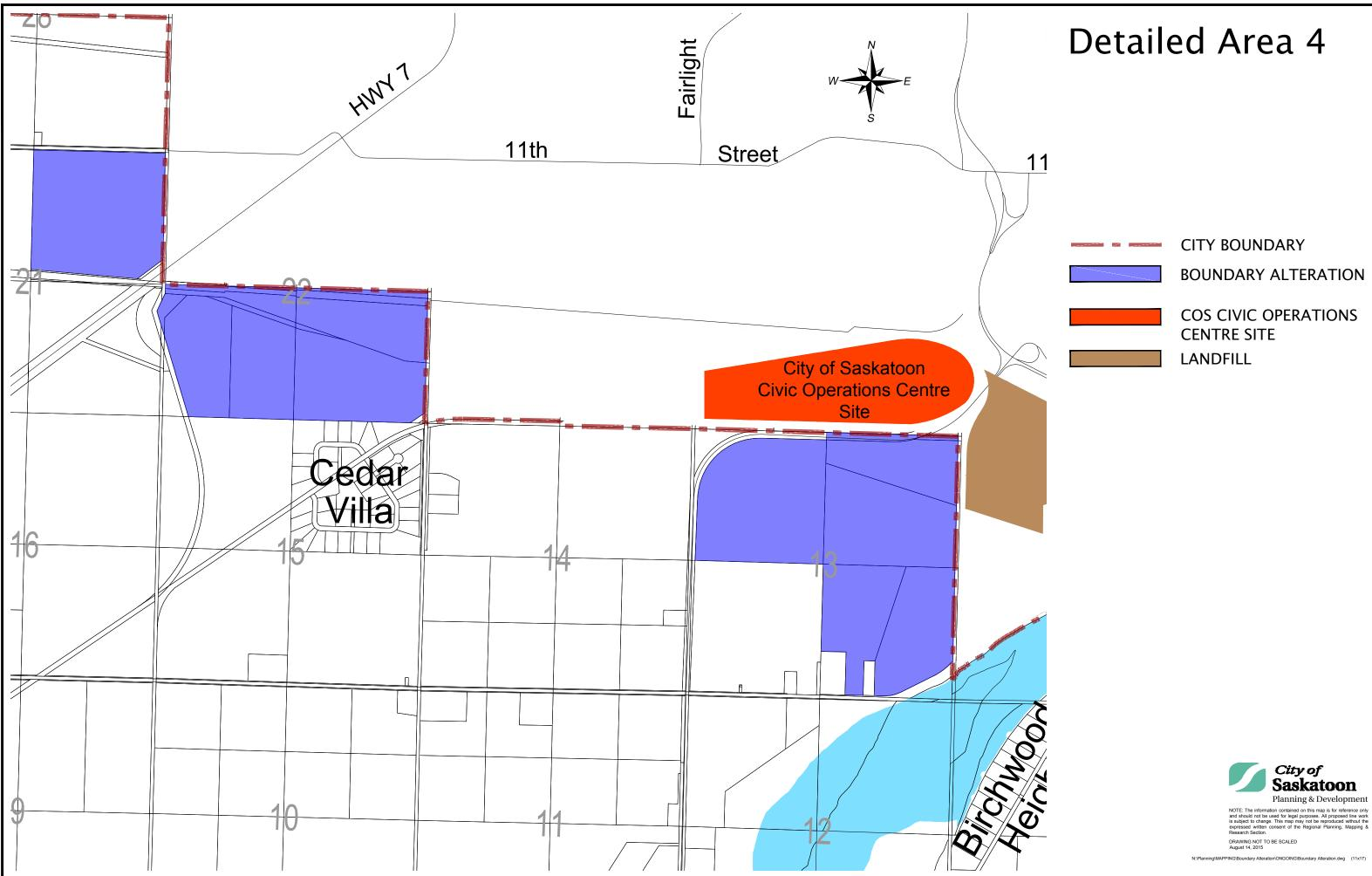
BOUNDARY ALTERATION



NOTE: The information contained on this map is for reference only and should not be used for legal purposes. All proposed line work is subject to change. This map may not be reproduced without the expressed written consent of the Regional Planning, Mapping & Research Section.

DRAWING NOT TO BE SCALED August 14, 2015

N:\Planning\MAPPING\Boundary Alteration\ONGOING\Boundary Alteration.dwg (11x17





Detailed Area 5



CITY BOUNDARY BOUNDARY ALTERATION



NOTE: The information contained on this map is for reference only and should not be used for legal purposes. All proposed line work is subject to change. This map may not be reproduced without the expressed written consent of the Regional Planning. Mapping & Research Section.

DRAWING NOT TO BE SCALED August 14, 2015

N:\Planning\MAPPING\Boundary Alteration\ONGOING\Boundary Alteration.dwg (11x17

