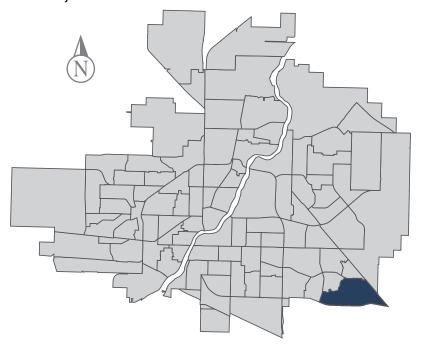
# Rosewood

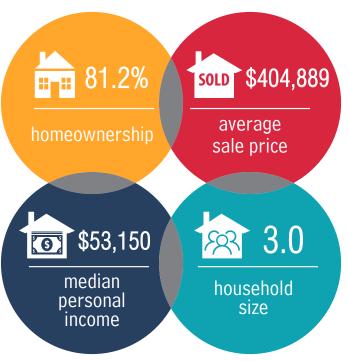
## **MUNICIPAL WARD 9**

## PC 7.5

**Population** 7,575



## COMMUNITY QUICK FACTS



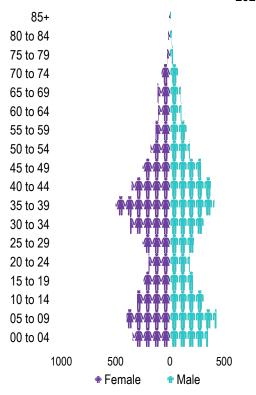


### **ROSEWOOD**

# NOLLY 6157 6840 7575 5444 6157 6840 2020 2021 2022 2023 Source: eHealth Saskatchewan, 2023

#### Age Group

2023



Source: eHealth Saskatchewan, 2023

#### **Ethnic Diversity**

* Higher number indicates greater diversity	2021
Rosewood	0.72
Saskatoon	0.46

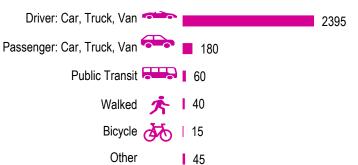
Source: 2021 Census

Mother Tongue		
Top Languages	2021	
English	4050	
Mandarin	195	
Urdu	225	
Punjabi (Panjabi)	195	
Pashto	10	
Cantonese	135	
Arabic	80	

Source: 2021 Census

#### **Mode of Travel to Work**

2021



Source: 2021 Census Long Form

Registered Vehicles		
	2021	2022
Total (LV & PV)	4662	5274
Per Person	0.7	0.7
Saskatoon Per Person	0.8	0.9

LV - light vehicles (commercial & private) PV - private passenger vehicle Source: SGI

#### **Education Level**

	2021
No Certificate/diploma/degree	190
High school certificate or equivalent	560
Apprentice/trades certificate/diploma	235
College/CEGEP/non-university cert./dipl.	570
University diploma or degree	230

Source: 2021 Census Long Form

Postsecondary Enrolment			
	2020	2021	2022
Saskatchewan Polytechnic	63	76	90
University of Saskatchewan	273	303	328

Source: Saskatchewan Polytechnic Administrative Office and University of Saskatchewan Registrar's Office

#### **Enrolment by School**

P- Saskatoon Public School	S - Gre	eater Saskatoon	Catholic Schools
	2020	2021	2022
Colette Bourgonje School (p)	458	507	656
St. Thérèse of Lisieux School (s)	366	450	551



# Household Structure 2021 One-family households 1535 Multiple-family households 20 Non-family households 470 Total one-parent families 150 Total households 2150 Household size 3

Source: 2021 Census

#### **Age of Dwelling** 2021 Before 1960 1% 1961-1980 0% 1981-1990 0% 1991-2000 0% 2001-2005 0% 2006-2010 4% 2011-2016 51% 2016-2021 43%

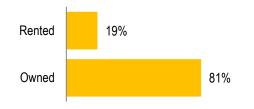
Source: 2021 Census

<b>Housing Affordabil</b>	ity	
Median Multiple	2021	2022
Saskatoon	3.98	3.81
Rosewood	5.56	4.79
Note: Median Multiple of 3.0 & under is rated as "affordable"		

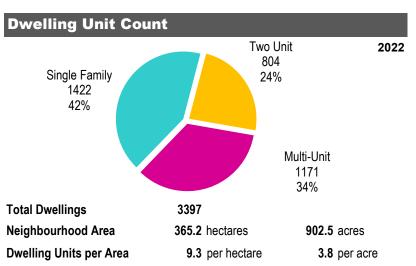
Source: City of Saskatoon, Assessment & Taxation and RBC Economics Research

Housing Costs	
	2021
Average Owner's Major Payments	\$2,236
Average Gross Rent	\$1,450
Source: 2021 Census	

Housing by Tenure



Source: 2021 Census



Source: City of Saskatoon, Planning & Development

Real Estate Sales			
2022	No. of Sales	Averaç	ge Price
Condo Townhouse	0	\$	-
High Rise Apt Condo	0	\$	-
Low Rise Apt Condo	16	\$	206,331
Semi-detached	0	\$	-
Semi-detached - two titles	0	\$	-
Single Family Dwelling	192	\$	603,447

Source: City of Saskatoon, Assessment & Taxation

Park Space		
2022	Hectares	Acres
Total Park Area	15.3	37.7
Population per Park Area	496.2	200.8

Park Type: N - Neighbourhood D - District MD - Multi-district SU- Special Use I - Industrial

N	1.1	2.6
N	0.9	2.2
N	5.0	12.2
N	0.8	2.1
N	3.0	7.3
N	0.3	0.8
N	1.9	4.7
N	2.3	5.8
	N N N N	N 0.9 N 5.0 N 0.8 N 3.0 N 0.3 N 1.9

Source: City of Saskatoon, Planning & Development

### **ROSEWOOD**

Voter T	urn-out (%)	
Provincial	2007	N/A
Federal	2008	N/A
Civic	2009	N/A
Federal	2011	N/A
Provincial	2011	N/A
Civic	2012	24%
Federal	2015	66%
Provincial	2016	40%
Civic	2016	32%
Federal	2019	70%
Provincial	2020	61%
Civic	2020	28%

Source: City of Saskatoon, City Clerk's office; Elections Saskatchewan; and Elections Canada

Licensed Home-Based Businesses				
		2021	2022	
	Saskatoon	5353	5293	
	Rosewood	175	170	
	Source: City of Sask	Source: City of Saskatoon, Business License Program		

Labour Force		
		2021
	Rosewood	Saskatoon
Labour Force Participation Rate	79.2%	69.7%
<b>Economic Dependency Ratio</b>	8.8%	19.5%
Median Total Income (personal)	\$56,080	\$43,820
Provincial Index of Median Income (base=100)	133.30	104.20
Canadian Index of Median Income (base=100)	134.60	105.20

Source: Statistics Canada, Income Statistics Division, T1 Family File (T1FF) based on the final tax file, 2021

