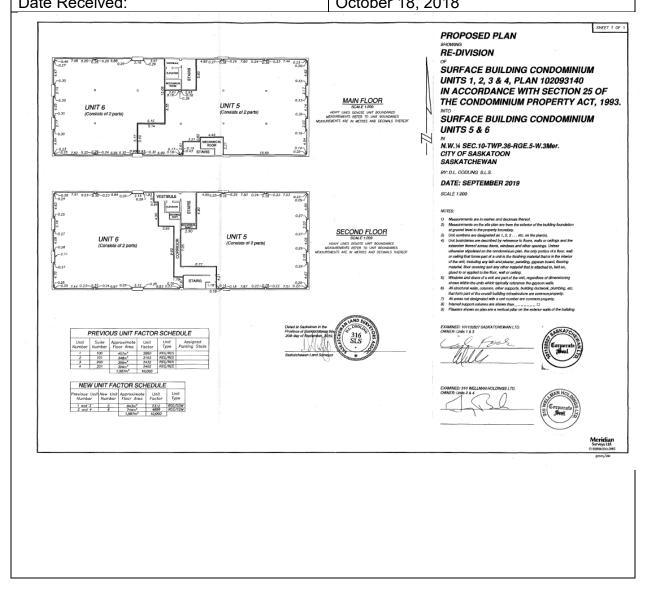
LAND USE APPLICATIONS RECEIVED FOR THE PERIOD FROM October 1, 2019 TO October 31, 2019

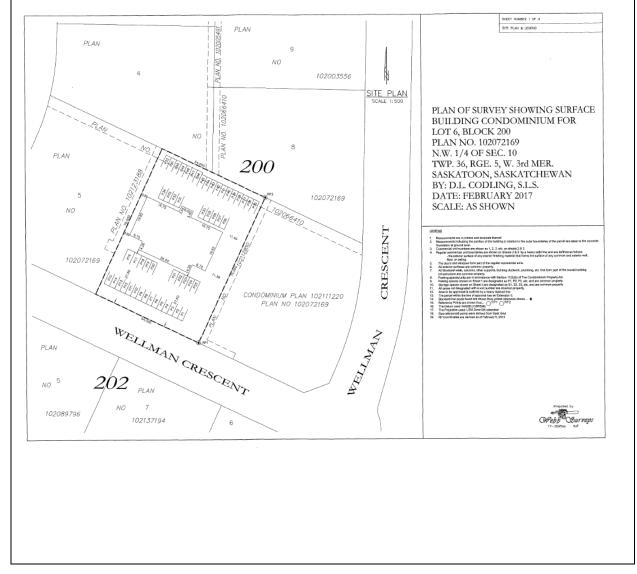
Condominium

Application No:	7/19
Applicant:	Condominium Corporation
Civic Address:	201 Wellman Lane, Units 5, 6, 100, 101, 200, 201
7	
Zoning Designation:	IB – Industrial Business District
Legal Description:	Units 1, 2, 3, 4, Plan No. 102093140
Neighbourhood:	Stonebridge
Proposed Use:	Existing condominium to be re-divided so
	that units 1 and 3 becomes unit 5 & units
	2 & 4 becomes unit 6.
Date Received:	October 18, 2018



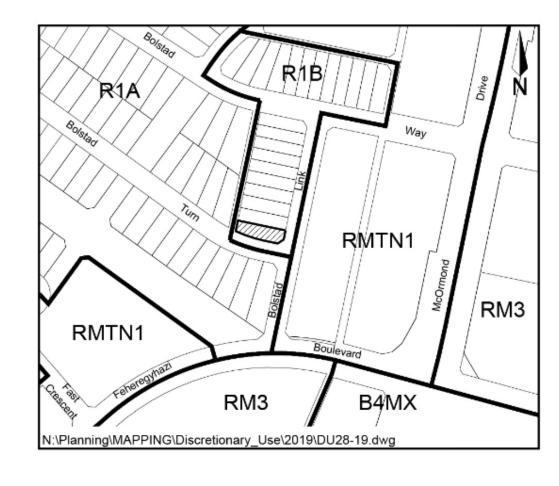
Condominium

Application No:	8/19
Applicant:	Pacific Place Hotels Inc.
Civic Address:	210 Wellman Crescent
Zoning Designation:	IB – Industrial Business District
Legal Description:	Unit 1, Condominium Plan No.
	102261068
Neighbourhood:	Stonebridge
Proposed Use:	To accommodate a re-division of the
	main floor from one commercial unit to 2
	commercial units and one servie unit.
Date Received:	October 24, 2018



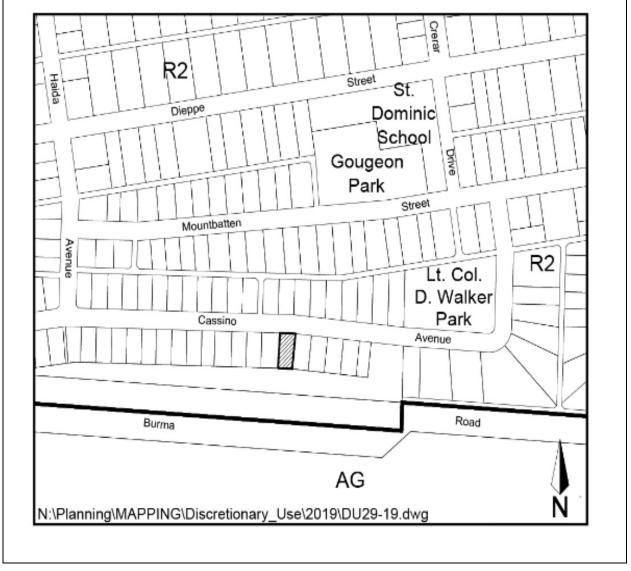
Discretionary Use

Application No:	D28/19
Applicant:	Roberta Delos Reyes
Civic Address:	438 Bolstad Link
Legal Description:	Lot 10, Block 710, Plan No. 10220791
Neighbourhood:	Aspen Ridge
Zoning Designation:	R1B – Small Lot One-Unit Residential
	District
Proposed Use:	Child Care Centre (12 children)
Date Received:	October 1, 2019



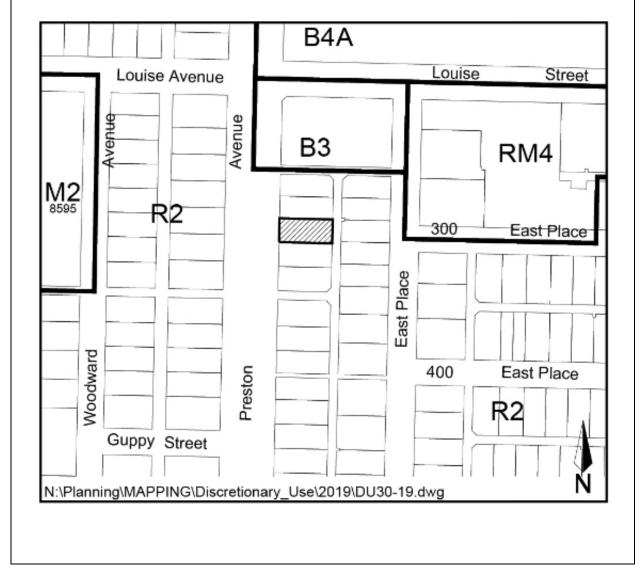
Discretionary Use

Application No:	D29/19
Applicant:	Trena Belhumeur
Civic Address:	3331 Cassino Avenue
Legal Description:	Lot 44, Block 1, Plan No. 79S24053 Ext.
	0
Neighbourhood:	Montgomery Place
Zoning Designation:	R2– One and Two Unit Residential
	District
Proposed Use:	Child Care Centre (12)
Date Received:	October 10, 2019



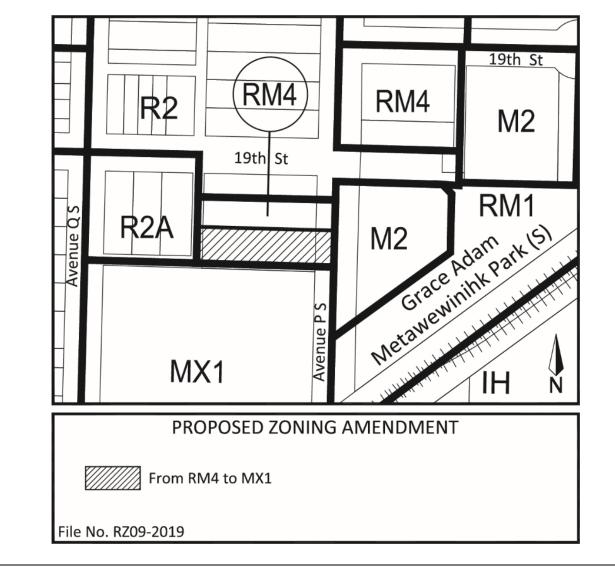
Discretionary Use

Application No:	D30/19
Applicant:	Shirley Porter/Sage Health Resources
	Inc.
Civic Address:	2421 Prestion Ave South
Legal Description:	Lot 6, Block 543, Plan No. 64S15314
Neighbourhood:	Eastview
Zoning Designation:	R2– One and Two Unit Residential
	District
Proposed Use:	Residential Care Home – Type II (10)
Date Received:	October 18, 2019



Rezoning

Application No:	Z9/19
Applicant:	Stewart Properties
Civic Address:	Text Amendment For 411 Ave P South
Legal Description:	Lots 10 & 11, Block 4, Plan No. G3978
	and Lot 12, Block 4, Plan No. A2086
Neighbourhood:	Pleasant Hill
Existing Zoning :	RM3 – Medium Density Multiple-Unit
	Dwelling District
Proposed Zoning:	MX1 – Mixed Use District 1
Date Received:	October 16, 2019

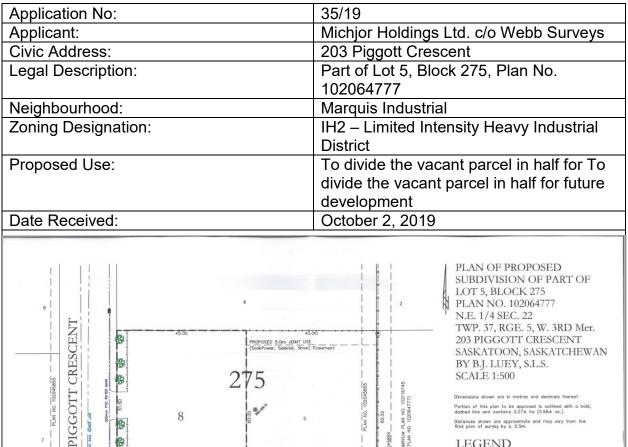


PLAN NO.

Cardon Participante

PAC SAN

桡



PLAN NO. 102045855

Tanta

60.00

120

/ PLAN NO. 1020647

MUNUM (PLAN N 02045855

Dimensions shown are in metres and decimals thereof Portion of this plan to be approved is outlined with a bold, dashed line and contains $0.27\pm$ ha ($0.66\pm$ ac.). Distances shown are approximate and may vary from the final plan of survey by \pm 0.5m.





Surveys Pebl

ADDress Pur STIAM SEWER LINE

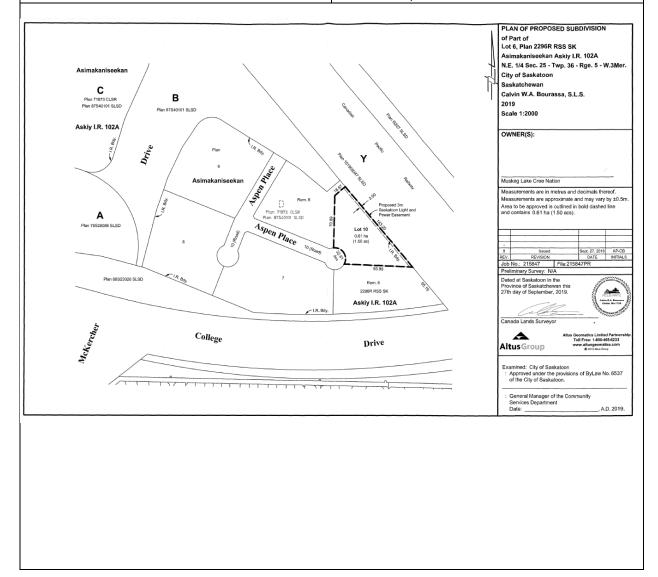
1

250mm PVC WATER MAIN 290mm PVC SAN, SEWER LINE

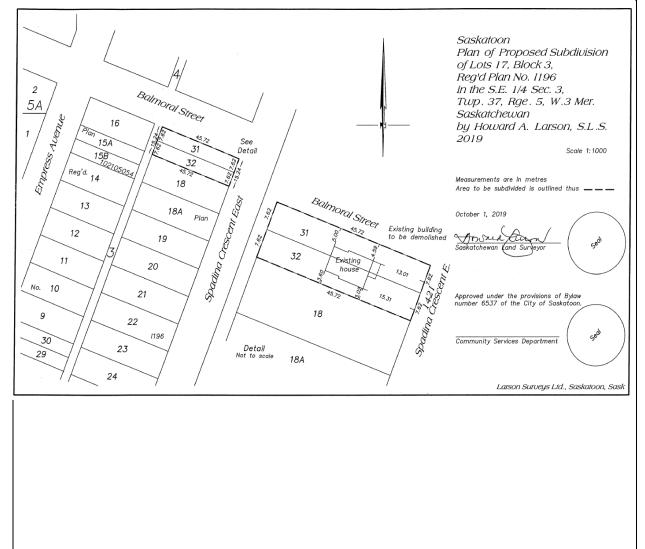
PIGGOTT CRESCENT

8

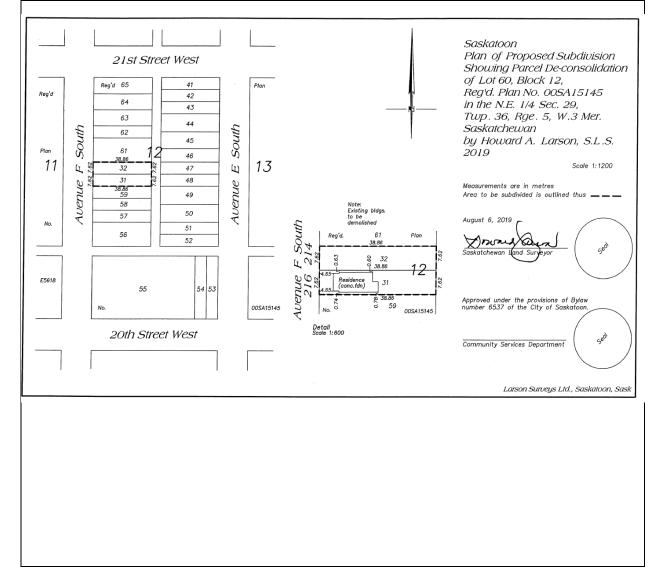
Application No:	36/19
Applicant:	Muskeg Lake Cree Nation c/o Altus
	Geomatics
Civic Address:	125 Aspen Place
Legal Description:	Lot 6, Plan No. 2296 RSS SK,
	Asimakaniseekan Askiy I.R. 102A
Neighbourhood:	Sutherland Industrial
Zoning Designation:	IL1 – General Light Industrial District
Proposed Use:	To create a new lot on the
	Asimakaniseekan Askiy I.R. 102A for the
	purposes of a new car wash facility
Date Received:	October 7, 2019



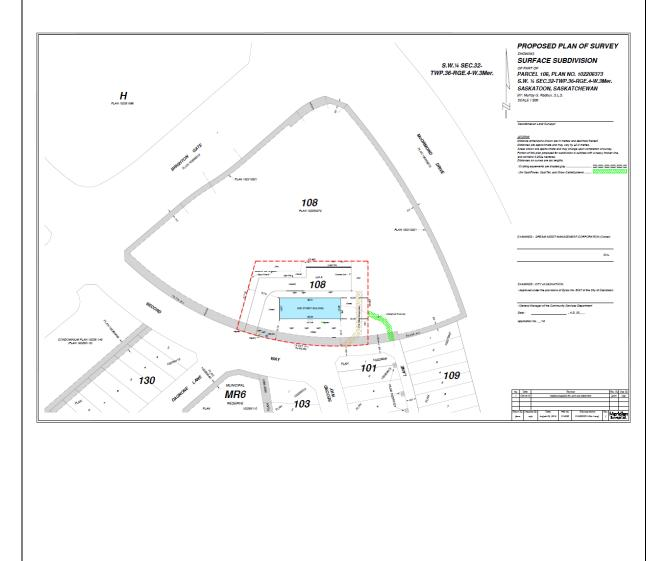
Application No:	37/19
Applicant:	CNS Developments Inc. c/o Larson
	Surveys
Civic Address:	1421 Spadina Cres East
Legal Description:	Lot 17, Block 3, Plan I196
Neighbourhood:	North Park
Zoning Designation:	R2 – One and Two Unit Residential
	District
Proposed Use:	To split lot into 2 separate titles and
	construct 2 detached houses
Date Received:	October 8, 2019



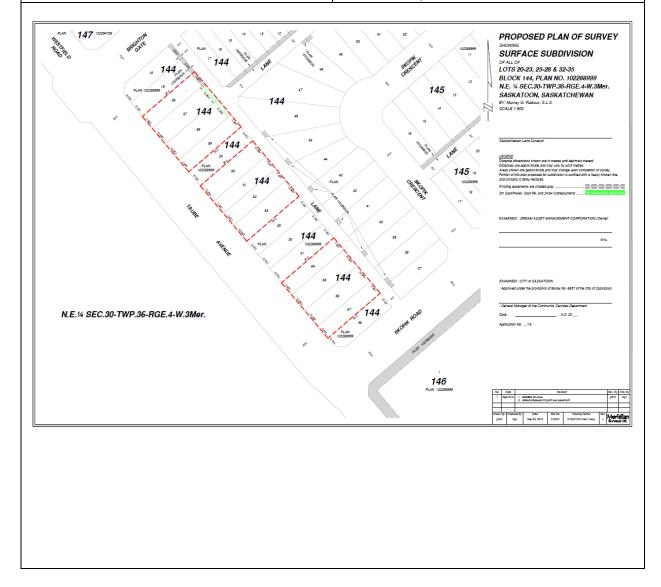
Application No:	38/19
Applicant:	Musa Ma Sayed c/o Larson Surveys
Civic Address:	216 Avenue F South
Legal Description:	Lot 60, Block 12, Plan No. 00SA15145
Neighbourhood:	Riversdale
Zoning Designation:	R2 – One and Two Unit Residential
	District
Proposed Use:	Demolish old building and construct 2
	new buildings
Date Received:	October 8, 2019



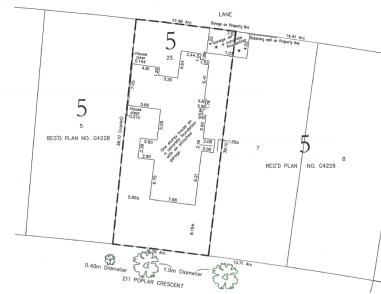
39/19
Dream Asset Management Corp.
c/o Meridian Surveys
115 Secord Way
Block 108, Plan No. 10228373
Brighton
RMTN1 – Medium Density Townhouse
Residential District 1
To subdivide 1 parcel out of Block 108,
Plan No. 102208373 and create a
remaining parcel.
October 16, 2019



Application No:	40/19
Applicant:	Dream Asset Management Corp.
	c/o Meridian Surveys
Civic Address:	Taube Avenue
Legal Description:	Block 144, Plan No. 102288999
Neighbourhood:	Brighton
Zoning Designation:	R1B – Small Lot One-Unit Residential
	District
Proposed Use:	Proposing to move the property lines of
	Lots 20-23, 60-63, & Lots 32-35
Date Received:	October 16, 2019



Cubarrison	
Application No:	41/19
Applicant:	Sashawna & Karl Miller
	c/o Webb Surveys
Civic Address:	211 Poplar Crescent
Legal Description:	Lot 6, Part of Lot 7, Block 5, Plan No.
	G4228
Neighbourhood:	Nutana
Zoning Designation:	R2 – One and Two Unit Residential
	District
Proposed Use:	The intent of this subdivision is to take 5ft
	from Lot 7 and add it to Lot 6, creating Lot
	25.
Date Received:	October 24, 2019
	PLAN OF PROPOSED
	SUBDIVISION OF
	LOT 6, & PART OF LOT 7, BLOCK 5





© 2019 SC-0252-19 BJF

Date Community Services Department

Page 13 of 15

Application No:	42/19
Applicant:	101113657 Saskatchewan Ltd.
	c/o Webb Surveys
Civic Address:	2502 Dawes Avenue
Legal Description:	Lot 19, Block 183, Plan No. 102125494
Neighbourhood:	South West Industrial
Zoning Designation:	IL1 – General Light Industrial District
Proposed Use:	The intent is to create a 2-unit bare land
	condominium
Date Received:	October 25, 2019

