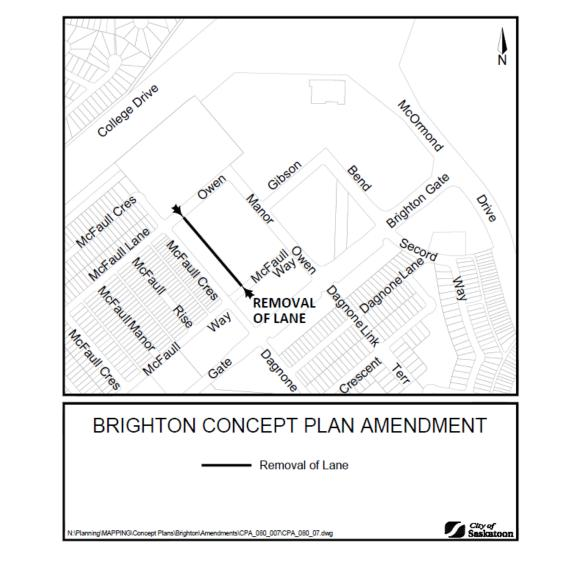
LAND USE APPLICATIONS RECEIVED FOR THE PERIOD FROM May 1 To June 30, 2021

Concept Plan Amendment:

Application No:	PL 4131 – 40 – 6
Address/Location:	Brighton Concept Plan Amendment
Applicant:	S&C Wilson Land Holdings Ltd. c/o
	Crosby Hanna & Associates
Legal Description:	Parcel B, Plan No. 102194759 ext. 5
Purpose of Amendment:	To remove the rear lane between Owen Manor and McFaull Way
Neighbourhood:	Brighton
Date Received:	May 12, 2021

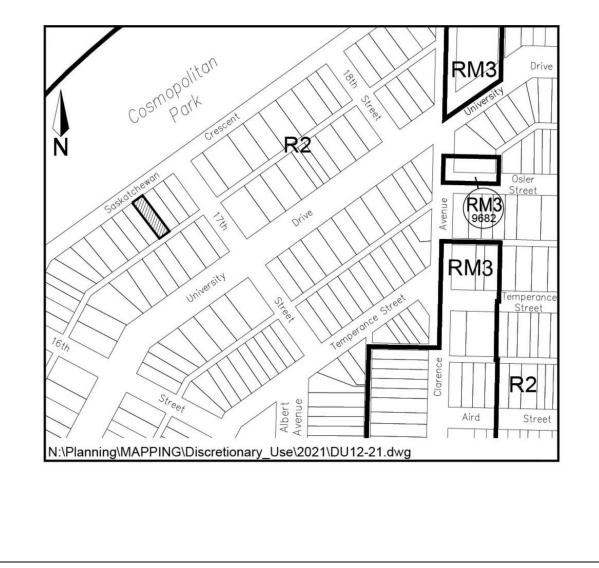


Concept Plan Amendment:

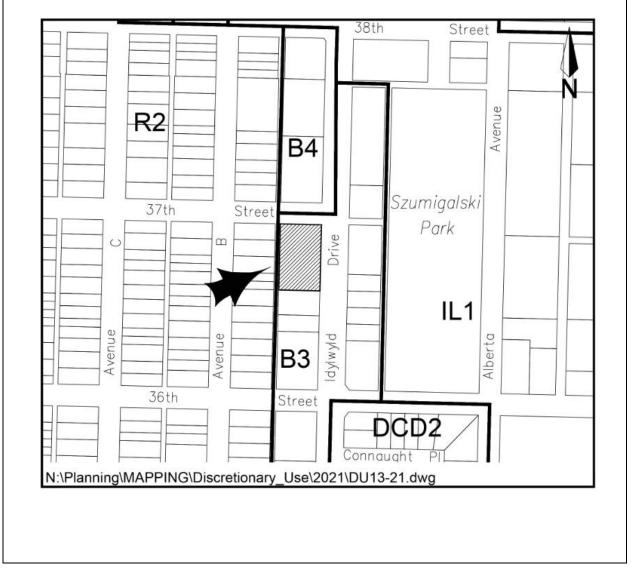
Application No:	PL 4131 - 36 - 4
Address/Location:	Kensington Concept Plan Amendment
Applicant:	Saskatoon Land
Legal Description:	Portion of NW 35-36-6 W3rd, Ext. 4
Purpose of Amendment:	Reconfigure and extend Antonini
	Court, land use change from Multi Unit
	Medium Density and Multi Unit
	(Stacked Group Townhouse) to Multi
	Unit (Group Townhouse), rear lane
	removal
Neighbourhood:	Kensington
Date Received:	May 21, 2021

Map currently not available

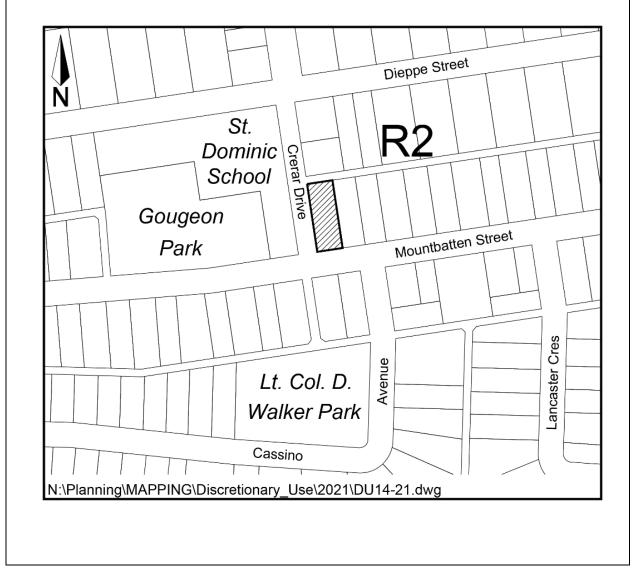
Application No:	D12/21
Applicant:	Robert Leier
Civic Address:	868 Saskatchewan Crescent East
Legal Description:	Lot 13, Block 124, Plan No. G461
Neighbourhood:	Nutana
Zoning Designation:	R2 – One and Two Unit Residential
	District
Proposed Use:	Garage Suite
Date Received:	May 18, 2021



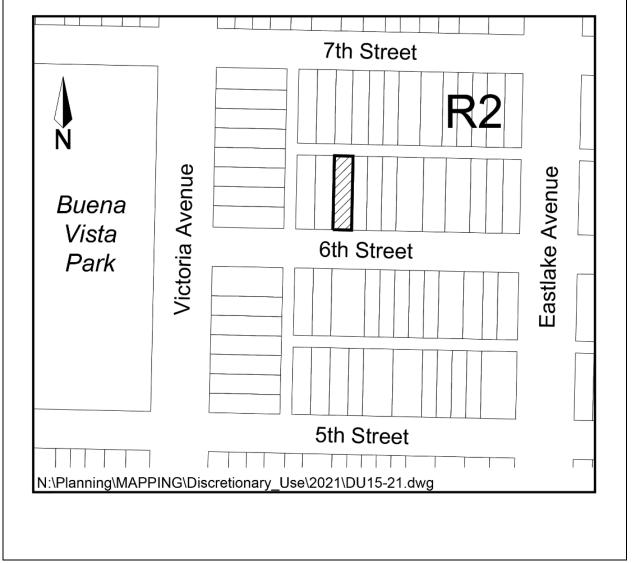
Application No:	D13/21
Applicant:	Istifo Brothers Property Ltd.
Civic Address:	1527 Idylwyld Drive North
Legal Description:	Lots 13-27, Block 27, Plan No. F5509
Neighbourhood:	Mayfair
Zoning Designation:	B3 – Medium Density Arterial Commercial
	District
Proposed Use:	Tavern
Date Received:	May 27, 2021



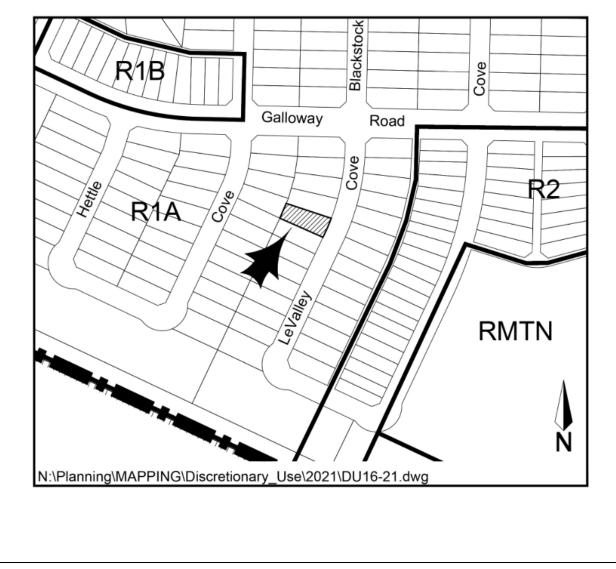
D14/21
Yehia Diab
3230 Mountbatten Street
Lot 11, Block 19, Plan No. 63S19590
Montgomery Place
R2 – One and Two Unit Residential
District
Residential Care Home Type II – 11
residents
April 12, 2021



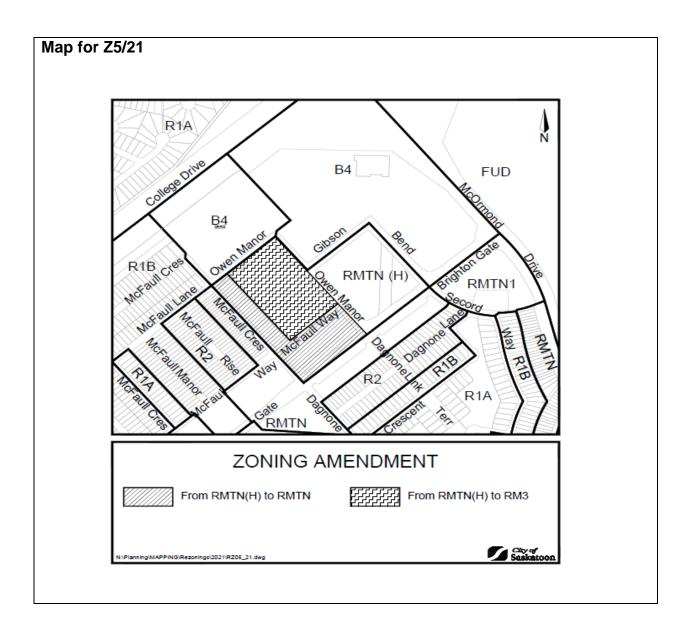
Application No:	15/21
Applicant:	Janelle Siegel
Civic Address:	415 6 th Street East
Legal Description:	Lot 34, Block 7, Plan No. G48
Neighbourhood:	Buena Vista
Zoning Designation:	R2 – One and Two Unit Residential
	District
Proposed Use:	Short-Term Rental Property
Date Received:	May 26, 2021



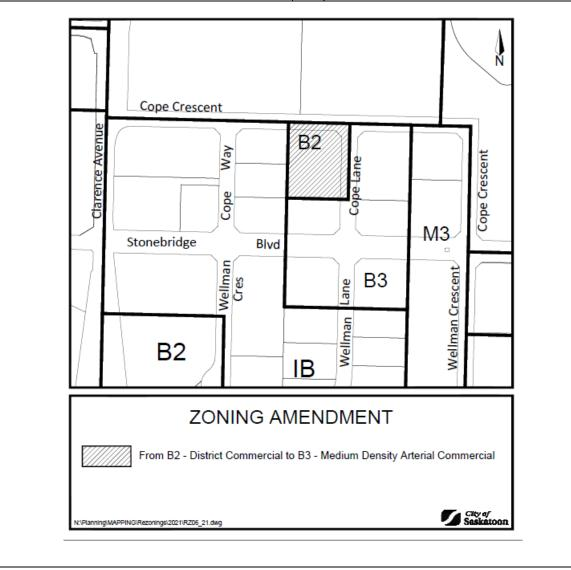
Application No:	16/21
Applicant:	Rajinder Kaur
Civic Address:	118 LeValley Cove
Legal Description:	Lot 17, Block 121, Plan No. 101955843
Neighbourhood:	Stonebridge
Zoning Designation:	R1A – One Unit Residential District
Proposed Use:	Child Care Centre – 12 children
Date Received:	June 28, 2021



Application No:	Z5/21
Applicant:	S&C Wilson Land Holdings Ltd. c/o
	Crosby Hanna & Associates
Civic Address:	N/A
Legal Description:	Parcel B, Plan No. 102194759 ext. 5
Neighbourhood:	Brighton
Existing Zoning:	RMTN – Townhouse Residential District
	subject to the Holding Symbol (H)
Proposed Zoning:	RMTN – Townhouse Residential District
	& RM3 – Medium Density Multiple-Unit
	Dwelling District
Proposed Use:	Rezoning in line with the approved
	Concept Plan. The Concept Plan
	Amendment is to remove the lane
	between Owen Manor and McFaull Way.
	Street Townhouses and Multiple Unit
	Dwelling(s)
Date Received:	May 12, 2021
Map on following page:	



Application No:	Z6/21
Applicant:	Enzogroup Realty Corporation
Civic Address:	311 Cope Lane
Legal Description:	Lot 4, Block 198, Plan No. 101946416
	Lot 5, Block 198, Plan No. 102066915
Neighbourhood:	Stonebridge
Existing Zoning:	B2 – District Commercial District
Proposed Zoning:	B3 – Medium Density Arterial Commercial
	District
Proposed Use:	Zoning changes B2 to B3 District in order
	for the opportunity to seek more diverse
	tenancy and future development
Date Received:	May 12, 2021



Application No:	Z7/21
Applicant:	Saskatoon Land
Civic Address:	N/A
Legal Description:	Portion of NW 35-36-6 W3rd, Ext. 4
Neighbourhood:	Kensington
Existing Zoning:	RMTN1 – Medium Density Townhouse
	Residential District 1 & RM3 – Medium
	Density Multiple Unit Dwelling District
Proposed Zoning:	RMTN – Townhouse Residential District
Proposed Use:	Residential
Date Received:	May 21, 2021

Map currently not available

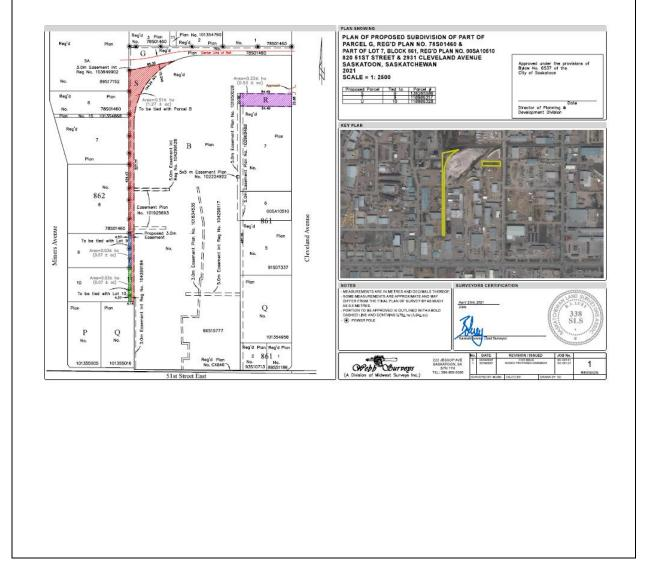
Application No:	Z8/21
Applicant:	City of Saskatoon
Civic Address:	NA
Legal Description:	NA
Neighbourhood:	NA
Existing Zoning:	R1B – Small Lot One-Unit Residential
	District
Proposed Zoning:	R1B – Small Lot One-Unit Residential
	District
Proposed Use:	Text Amendment to R1B, provide
	frontage on MR
Date Received:	June 9, 2021

Map not required

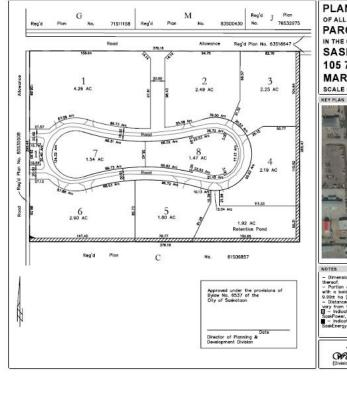
Application No:	Z9/21
Applicant:	Great Western Brewing Company
Civic Address:	510 1st Ave N
Legal Description:	Lots 32 & 33, Block 186,
	Plan No. 99SA24455
Neighbourhood:	City Park
Existing Zoning:	IL1 – General Light Industrial District
Proposed Zoning:	IH – Heavy Industrial District, subject to a
	zoning agreement
Proposed Use:	Brewery
Date Received:	June 23, 2021

Map currently not available

Application No:	25/21
Applicant:	Wright Construction / City of Saskatoon
Civic Address:	2931 Cleveland Avenue
Legal Description:	Lot 7, Block 861, Plan No. 00SA10510
Neighbourhood:	Hudson Bay Industrial
Zoning Designation:	IH – Heavy Industrial District
Proposed Use:	To subdivide a portion of Parcel G and tie it to neighboring parcels and to subdivide a single industrial parcel from Lot 7
Date Received:	May 12, 2021



Application No:	26/21
Applicant:	FFUN Enterprises Inc.
Civic Address:	105 71 st Street East
Legal Description:	Blocks A, B & E, Plan No. 102278392
Neighbourhood:	Marquis Industrial
Zoning Designation:	IL1 – General Light Industrial District
Proposed Use:	To create 8 commercial bare land
	condominium units
Date Received:	May 21, 2021

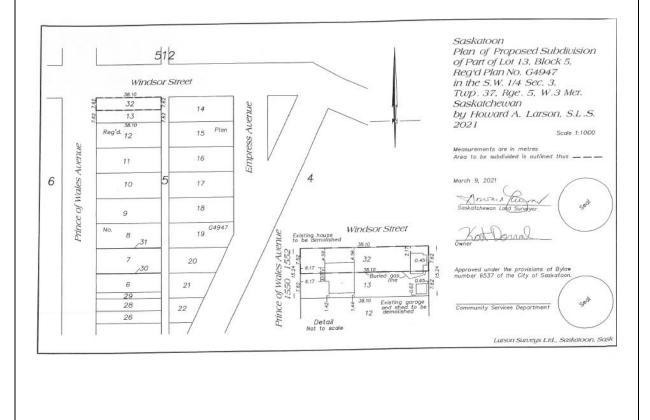


PLAN OF PROPOSED BARE LAND CONDOMINIUM OF ALL OF PARCEL G, PLAN NO. 102278392 IN THE CITY OF SASKATOON, SASKATCHEWAN 105 71st STREET EAST MARCH 2021 SCALE = 1: 2000 KEY PLAN

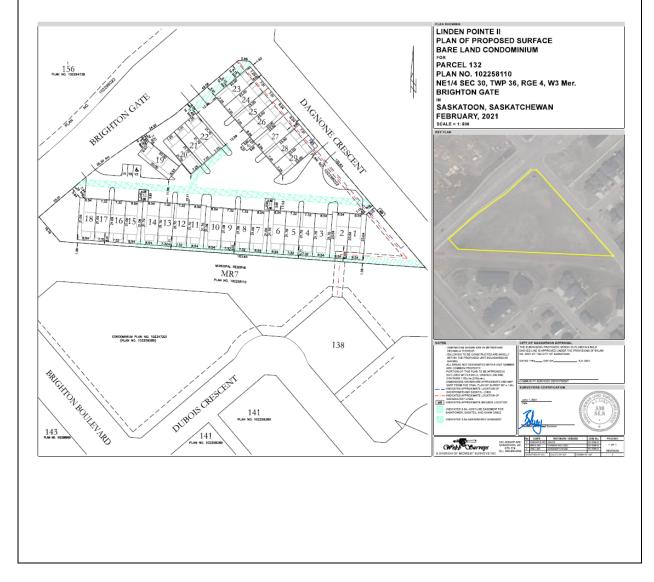




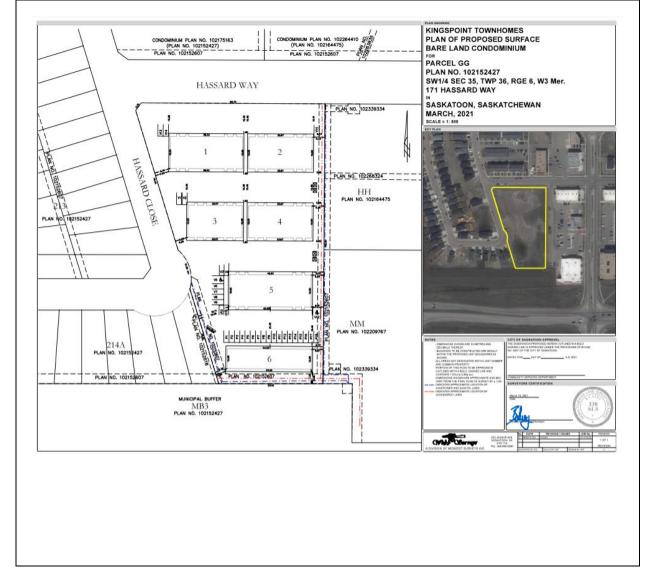
Application No:	27/21
Applicant:	Katlan Dorval
Civic Address:	1550 Prince of Wales Avenue
Legal Description:	Lot 13, Block 5, Plan No. G4947
Neighbourhood:	North Park
Zoning Designation:	R2 – One and Two Unit Residential
	District
Proposed Use:	To subdivide a residential site into two
	development sites
Date Received:	May 27, 2021



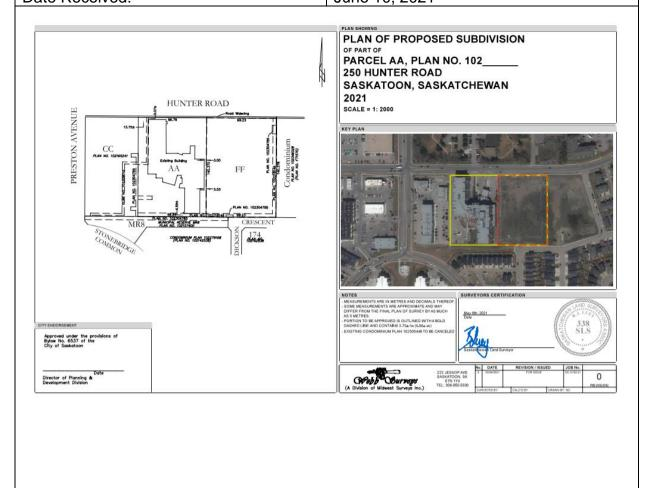
Application No:	28/21
Applicant:	North Ridge Townhomes Ltd.
Civic Address:	625 Dagnone Crescent
Legal Description:	Block 132, Plan No. 102258110
Neighbourhood:	Brighton
Zoning Designation:	RMTN – Townhouse Residential District
Proposed Use:	To create a bare land condominium site
	with 29 residential units
Date Received:	June 2, 2021




Application No:	29/21
Applicant:	North Prairie Developments Ltd.
Civic Address:	171 Hassard Way
Legal Description:	Block GG, Plan No. 102152427
Neighbourhood:	Kensington
Zoning Designation:	RMTN1 – Medium Density Townhouse
	Residential District 1
Proposed Use:	To create 6 bare land condominium units
	for residential dwelling group sites
Date Received:	June 7, 2021



Application No:	31/21
Applicant:	Presidio Holdings Inc. & Luthercare
	Holdings Inc.
Civic Address:	250 Hunter Road
Legal Description:	Block AA, Plan No. 102165241
Neighbourhood:	Stonebridge
Zoning Designation:	M3 – General Institutional Service District
Proposed Use:	To subdivide part of parcel AA for future
	development under M3 zoning
Date Received:	June 10. 2021



Application No:	32/21
Applicant:	101286103 Saskatchewan Ltd.
Civic Address:	275 Kensington Boulevard
Legal Description:	Block EE, Plan No. 102164475
Neighbourhood:	Kensington
Zoning Designation:	B1B – Neighbourhood Commercial Mixed
	Use District
Proposed Use:	The intent of this re-division is to create 4
	individual commercial bare land units
	within the existing bare land unit 4
Date Received:	June 16, 2021



35/21
RRD Construction Group Ltd.
1314 Empress Avenue
Lot 6, Block 3, Plan No. I196
North Park
R2 – One and Two Unit Residential
District
To subdivide a residential site into two
development sites
June 29, 2021

