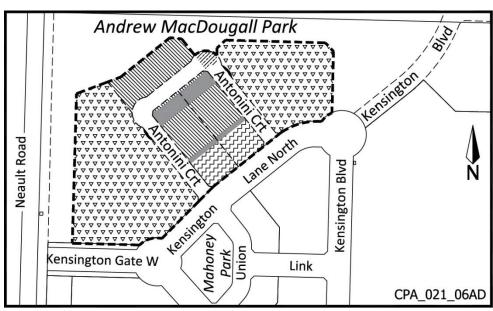
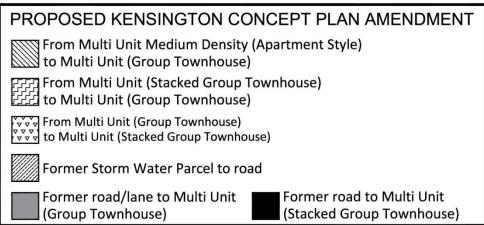
LAND USE APPLICATIONS September to December 31, 2021

Concept Plan Amendment:

Application No:	Z07/21
Address/Location:	Kensington Concept Plan - Antonini
	Court
Applicant:	Saskatoon Land
Legal Description:	Portion of NW 35-36-6 W3rd, Ext. 4
Purpose of Amendment:	Reconfigure and extend Antonini
	Court, land use change from Multi Unit
	Medium Density and Multi Unit
	(Stacked Group Townhouse) to Multi
	Unit (Group Townhouse), rear lane
	removal
Neighbourhood:	Kensington
Date Received:	Dec. 2021 Map update

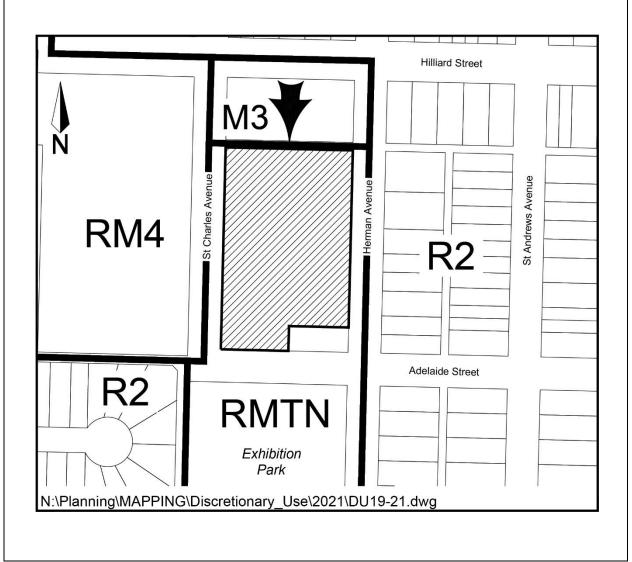




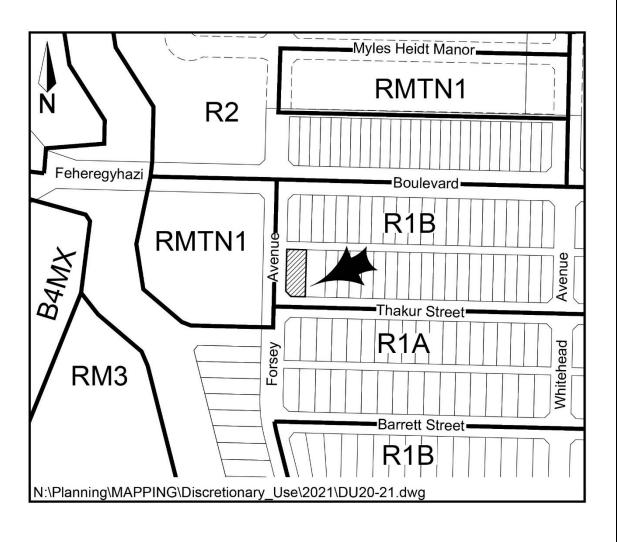
Discretionary Use	D18/21
Application No:	
Applicant:	Sabina Jain (12221454 Canada Inc.)
Civic Address:	1426 10 th Street East
Legal Description:	Plan G781, Lot 7, Blk 18, Surface Parcel
	120268795
Neighbourhood:	Varsity View
Zoning Designation:	R2 - One and Two Unit Residential
	District
Proposed Use:	Short Term Rental Property
Date Received:	September 9, 2021
11th Street	



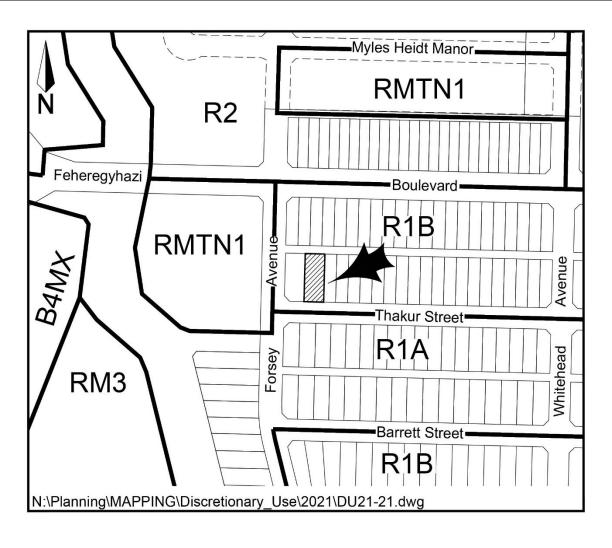
Application No:	D19/21
Applicant:	Riverside Christian School
Civic Address:	2228 Herman Avenue
Legal Description:	Plan GV, Blk 13, Lot 11 to 43, INCL EX
	27 & 28
Neighbourhood:	Exhibition
Zoning Designation:	RMTN - Townhouse Residential District
Proposed Use:	Classroom Portables
Date Received:	September 20, 2021



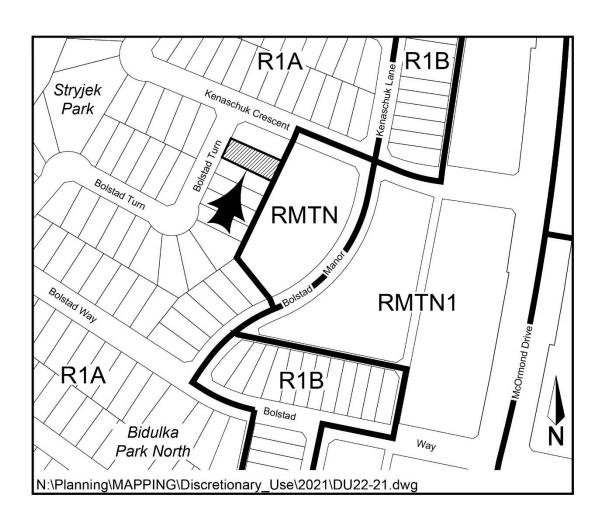
Application No:	D20/21
Applicant:	D & S Homes
Civic Address:	103 Thakur St
Legal Description:	Plan 102301085, Lot 1, Blk 723, Surface
	Parcel 203549755
Neighbourhood:	Aspen Ridge
Zoning Designation:	R1B - Small Lot One-Unit Residential
	District
Proposed Use:	Residential Care Home Type II
Date Received:	September 28, 2021



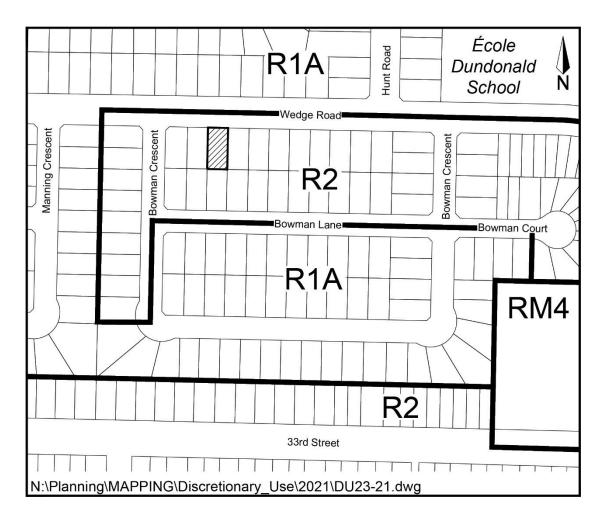
Application No:	D21/21
Applicant:	D & S Homes
Civic Address:	107 Thakur Street
Legal Description:	Plan 102301085, Lot 2, Blk 723, Surface
	Parcel 203549755
Neighbourhood:	Aspen Ridge
Zoning Designation:	R1B - Small Lot One-Unit Residential
	District
Proposed Use:	Residential Care Home Type II
Date Received:	September 28, 2021



Application No:	D22/21
Applicant:	Evershine Construction
Civic Address:	754 Bolstad Turn
Legal Description:	Plan 102207912, Lot 28, Blk 712, Surface
	Parcel 203205103
Neighbourhood:	Aspeng Ridge
Zoning Designation:	R1A - One Unit Residential District
Proposed Use:	Residential Care Home Type II
Date Received:	September 13, 2021

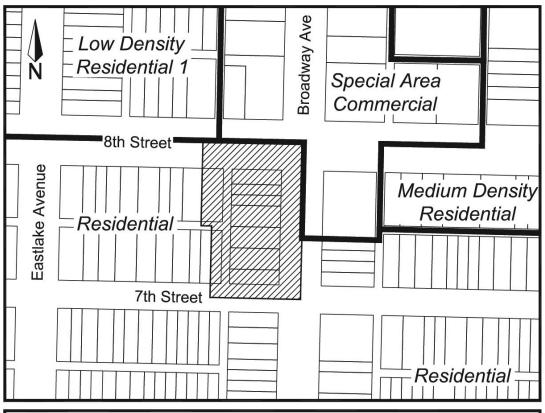


Application No:	D23/21
Applicant:	At Risk Together Community Service Co-
	Operative (ART)
Civic Address:	239 Wedge Road
Legal Description:	Plan 79S16566, Lot 3, Blk 964, Surface
	Parcel 117140262
Neighbourhood:	Dundonald
Zoning Designation:	R2 - One and Two Unit Residential
	District
Proposed Use:	Child Care Center
Date Received:	September 13, 2021



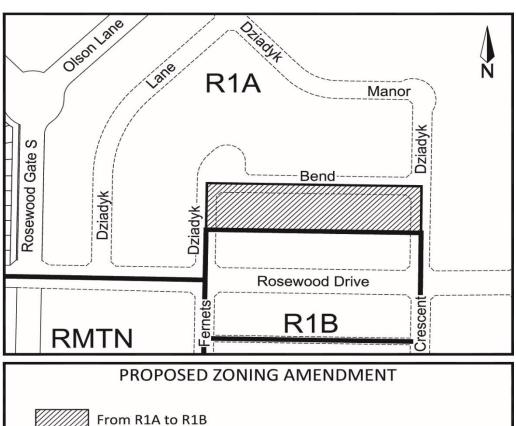
Official Community Plan

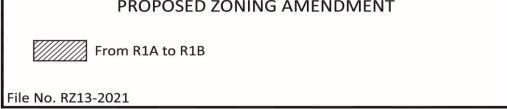
Application/Amendment No:	OCP 8/21
Applicant:	Saska Land Development Corp
Civic Address:	528 8th Street East, 1100-1122 Broadway
	Avenue, 529 7th Street East
Legal Description:	Plan G103, Blk 20, Lot 7, 8, 9, 18, and 19
Proposed Use:	Buena Vista / Ward 6
Current Land Use Designation:	R2 - One and Two-Unit Residential District &
_	M1 - Local Institutional Service District
Proposed Land Use Designation:	Special Area Commercial
Neighbourhood:	Mixed use commercial, office & residential
Date Received:	November 23, 2021



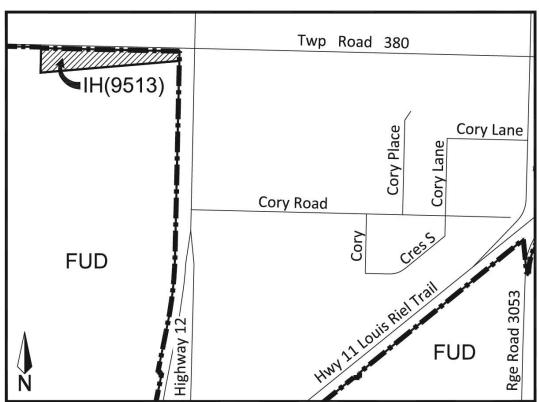
PROPOSED OFFICIAL COMMUNITY PLAN AMENDMENT From Residential to Special Area Commercial File No. OCP08-2021

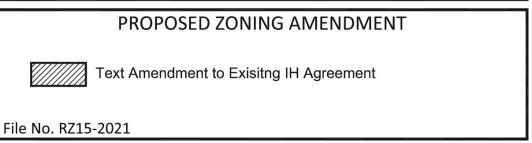
Application No:	Z13/21
Applicant:	Arbutus Properties
Civic Address:	N/A
Legal Description:	Part of Parcel DD & EE, Block 39, Plan
	No. 102028586 & Part of Parcel B2, Plan
	No. 102197167
Neighbourhood:	Rosewood
Existing Zoning:	R1A – One Unit Residential District
Proposed Zoning:	R1B – Small Lot One Unit Residential
	District
Proposed Use:	Zoning Amendment from R1A to R1B
Date Received:	August 26, 2021



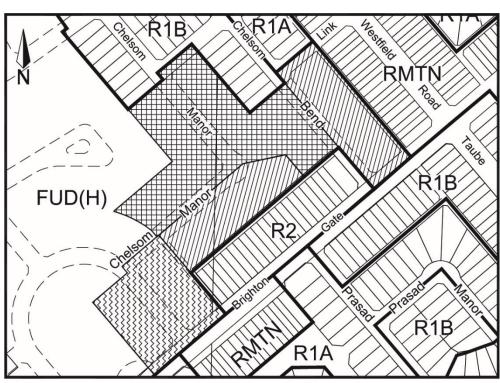


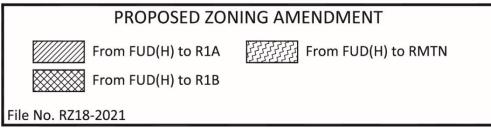
Application No:	Z15/21
Applicant:	Impact Asphalt and Concrete Crushing
	Ltd.
Civic Address:	305510 Township Road 380
Legal Description:	Block A, Plan No. 102194669
Neighbourhood:	North West Development Area
Existing Zoning:	IH Heavy Industrial District
Proposed Zoning:	IH Heavy Industrial District
Proposed Use:	Zoning Agreement Text Amendment
Date Received:	September 15, 2021



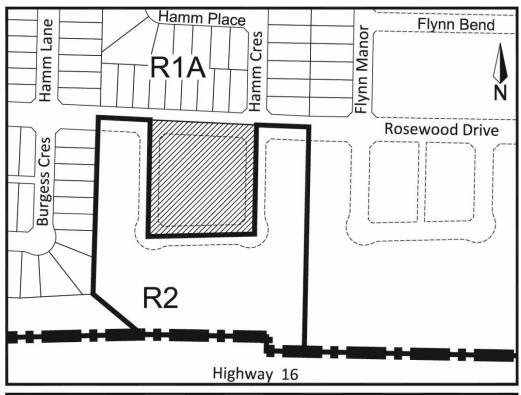


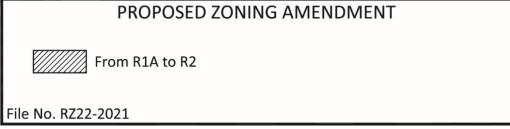
Application No:	Z18/21
Applicant:	BDM Enterprises LTD.
Civic Address:	N/A
Legal Description:	Block LL1, Plan 102343979
Neighbourhood:	Brighton, Ward 8
Existing Zoning:	FUD - Future Urban Development District
Proposed Zoning:	R1A One Unit Residential District, R1B Small Lot
	One-Unit Residential District, & RMTN Townhouse
	Residential District
Proposed Use:	One Unit Dwelling(OUD), Small-Lot OUD, Street
	Townhouses
Date Received:	October 13, 2021



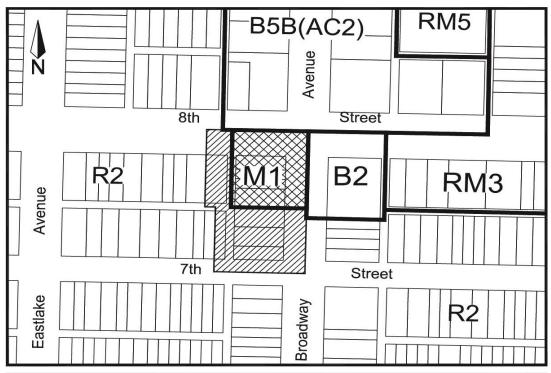


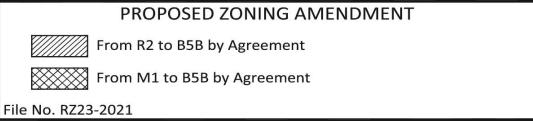
Application No:	Z22/21
Applicant:	Boychuk Investments Ltd.
Civic Address:	N/A
Legal Description:	Parcel BB, Plan No. 101875394
Neighbourhood:	Rosewood, Ward 9
Existing Zoning:	R1A - One-Unit Residential District
Proposed Zoning:	R2 - One and Two-Unit Residential District
Proposed Use:	One-two Unit Residential
Date Received:	November 9, 2021



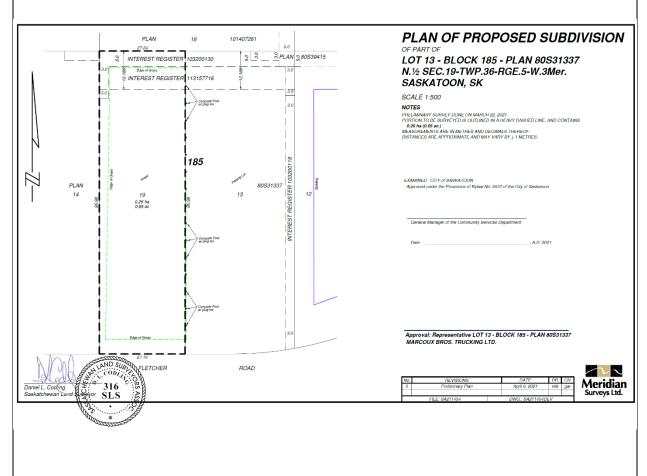


Application No:	Z23/21
Applicant:	Saska Land Development Corp
Civic Address:	528 8th Street East, 1100-1122 Broadway
	Avenue, 529 7 th Street East
Legal Description:	Plan G103, Blk 20, Lot 7, 8, 9, 18, and 19
Neighbourhood:	Buena Vista / Ward 6
Existing Zoning:	R2 - One and Two-Unit Residential District &
	M1 - Local Institutional Service District
Proposed Zoning:	B5B - Broadway Commercial District by
	Agreement
Proposed Use:	Mixed use commercial, office & residential
Date Received:	November 23, 2021






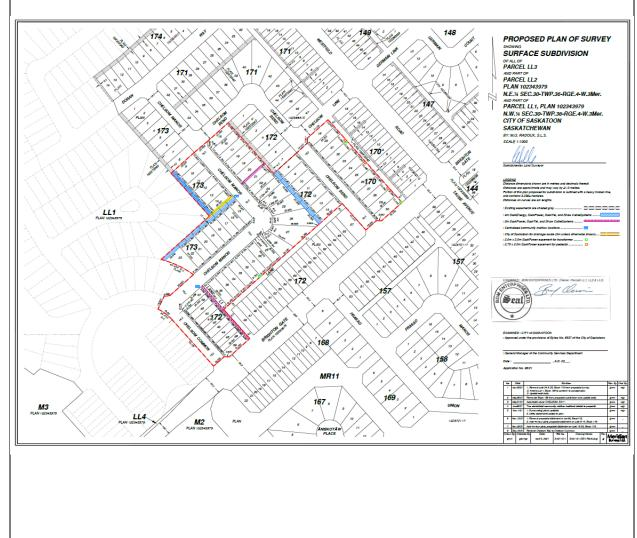
Application No:	30/21
Applicant:	Meridian Surveys Ltd.
Civic Address:	1359 Fletcher Road
Legal Description:	Lot 13, Block 185, Plan No.
Neighbourhood:	South West Industrial
Zoning Designation:	IL1 - General Light Industrial District
Proposed Use:	To create a new industrial development
	site
Date Received:	September 1, 2021



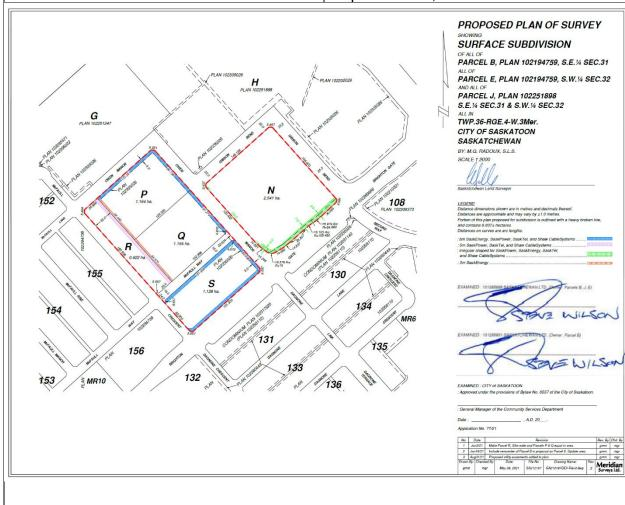
Application No:	33/21
Applicant:	Meridian Surveys Ltd.
Civic Address:	235 Feheregyhazi Boulevard
Legal Description:	Parcel B, Plan No. 102201769
Neighbourhood:	Aspen Ridge
Zoning Designation:	RMTN1 - Medium Density Townhouse
	Residential District 1
Proposed Use:	To create 21 residential bare land sites
Date Received:	September 1, 2021



Application No:	36/21
Applicant:	Meridian Surveys Ltd.
Civic Address:	Chelsom Common, Chelsom Manor,
	and Chelsom Bend
Legal Description:	Parcel LL3 and Parts of Parcel LL1 &
	LL2, Plan No. 102343979
Neighbourhood:	Brighton
Proposed Zoning (Z18/21):	R1A One Unit Residential District, R1B
	Small Lot One-Unit Residential District,
	& RMTN Townhouse Residential
	District
Proposed Use:	To create 67 residential development
	sites
Date Received:	December 16, 2021



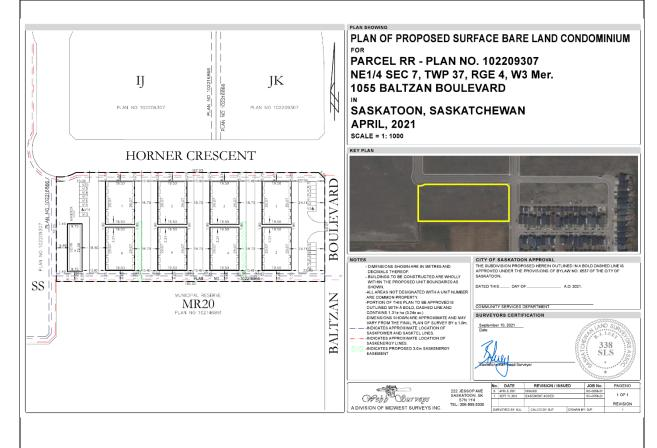
Application No:	42/21
Applicant:	Meridian Surveys Ltd.
Civic Address:	McFall Way, Gibson Bend, and Owen
	Manor
Legal Description:	Parcel B & E, Plan No. 102194759 and
	Parcel J, Plan No. 102251898
Neighbourhood:	Brighton
Zoning Designation:	RMTN(H), RMTN – Townhouse
	Residential District and RM3 – Medium
	Density Multiple-Unit Dwelling District
Proposed Use:	To remove a lane and create 5
	development sites
Date Received:	September 21, 2021



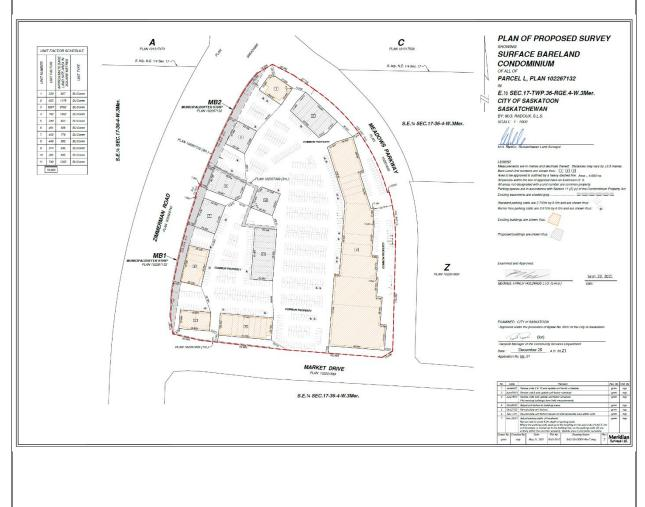
Application No:	56/21
Applicant:	Webb Surveys
Civic Address:	451 Cornish Road
Legal Description:	Lot 2, Block 192, Plan No. 102022186
Neighbourhood:	Stonebridge
Zoning Designation:	M2 – Community Institutional
	Service District
Proposed Use:	To create two commercial development
	sites
Date Received:	September 7, 2021



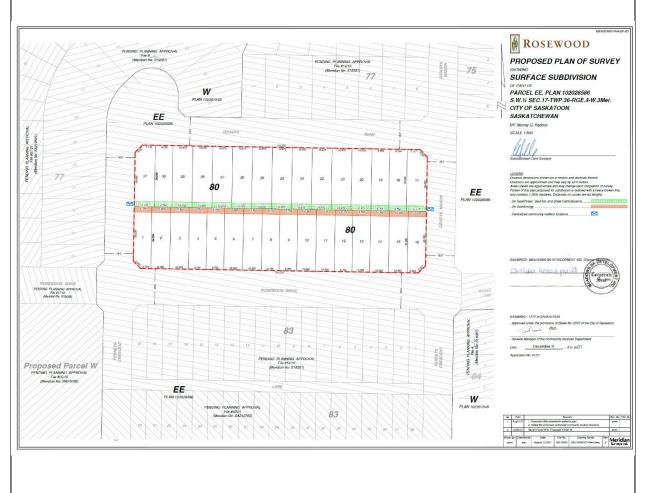
Application No:	58/21
Applicant:	Webb Surveys
Civic Address:	1055 Baltzan Boulevard
Legal Description:	Parcel RR, Plan No. 102209307
Neighbourhood:	Evergreen
Zoning Designation:	RMTN1 – Medium Density Townhouse
	Residential District 1
Proposed Use:	To create 9 residential bare land condo
	units
Date Received:	September 16, 2021



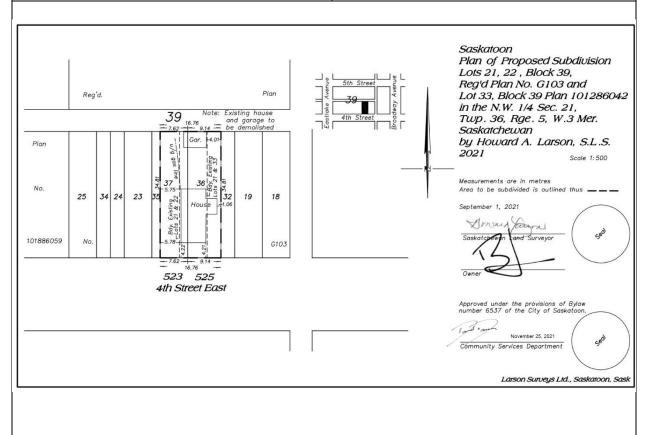
Application No:	59/21
Applicant:	Meridian Surveys Ltd.
Civic Address:	3000 Meadows Parkway
Legal Description:	Parcel L, Plan No. 102267132
Neighbourhood:	Rosewood
Zoning Designation:	B4 – Arterial and Suburban Commercial
	District
Proposed Use:	To create 11 bare land condo units
Date Received:	November 30, 2021



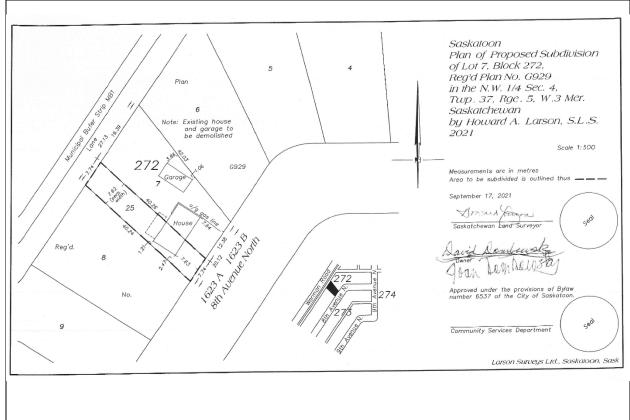
Application No:	61/21
Applicant:	Meridian Surveys Ltd.
Civic Address:	Dziadyk Bend and Rosewood Drive
Legal Description:	Part of Parcel EE, Plan No. 102028586
Neighbourhood:	Rosewood
Zoning Designation:	R1A – One Unit Residential District and R1B – Small Lot One Unit Residential
	District
Proposed Use:	To create 31 residential development
	sites
Date Received:	November 22, 2021



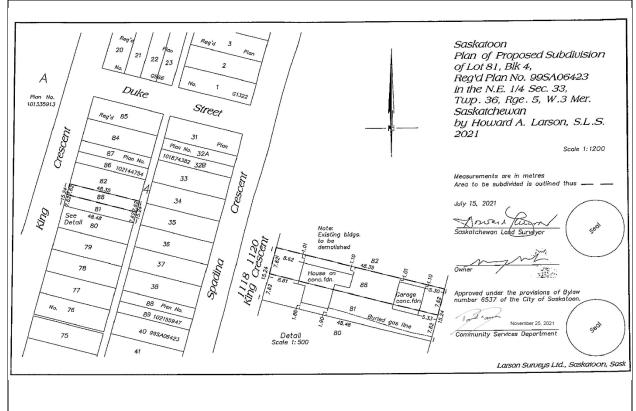
Application No:	63/21
Applicant:	Larson Surveys Ltd.
Civic Address:	523 4 th Street E
Legal Description:	Lots 21 & 22, Block 39, Plan No. G103 and Lot 33, Block 29, Plan No. 101286042
Neighbourhood:	Buena Vista
Zoning Designation:	R2 – One and Two Unit Residential District
Proposed Use:	To create two residential development sites
Date Received:	October 6, 2021




Application No:	65/21
Applicant:	Larson Surveys Ltd.
Civic Address:	1623 8 th Ave N
Legal Description:	Lot 7, Block 272, Plan No. G929
Neighbourhood:	North Park
Zoning Designation:	R2 – One and Two Unit Residential
	District
Proposed Use:	To create two residential development
	sites
Date Received:	October 19, 2021




Application No:	66/21
Applicant:	Larson Surveys Ltd.
Civic Address:	1118 King Crescent
Legal Description:	Lot 81, Block 4, Plan 99SA06423
Neighbourhood:	City Park
Zoning Designation:	R2 – One and Two Unit Residential
	District
Proposed Use:	To create two residential development
	sites
Date Received:	October 21, 2021



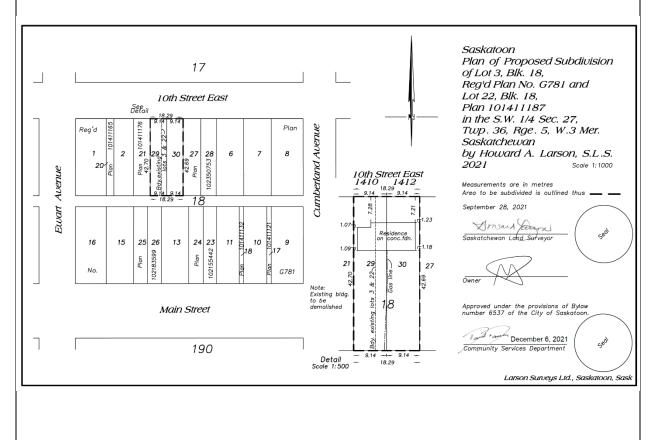
Application No:	70/21
Applicant:	Webb Surveys
Civic Address:	2614 1st Avenue N
Legal Description:	Lot 7, Block 635, Plan No. 79S22381
Neighbourhood:	North Industrial
Zoning Designation:	IH – Heavy Industrial District
Proposed Use:	To create two commercial development
	sites
Date Received:	October 21, 2021



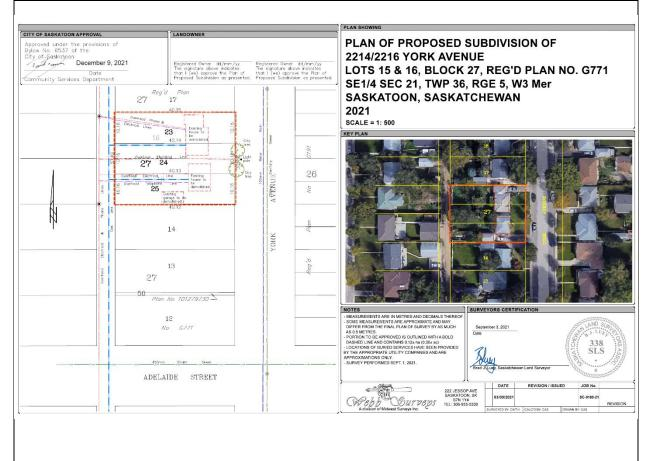
Application No:	71/21
Applicant:	Valard Geomatics
Civic Address:	2875 McOrmond Drive
Legal Description:	Part of Parcel X, Plan No. 102038150
Neighbourhood:	Evergreen
Zoning Designation:	R1A – One Unit Residential District
Proposed Use:	To create a site for a SaskTel monopole
	tower
Date Received:	December 16, 2021



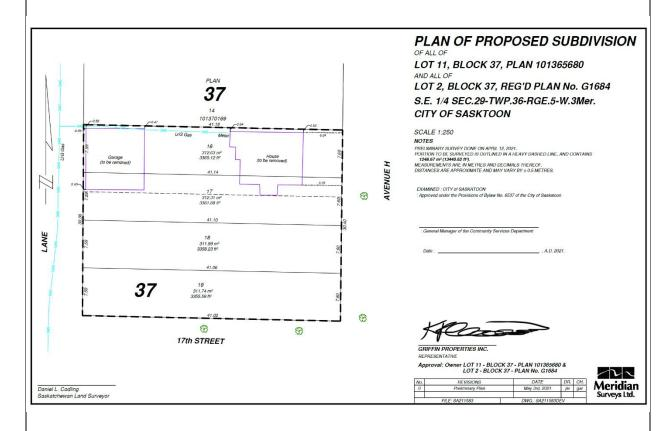
Application No:	72/21
Applicant:	Larson Surveys Ltd.
Civic Address:	1412 10 th Street E
Legal Description:	Lot 3, Block 18, Plan No. G781 and Lot
-	22, Block 18, Plan No. 101411187
Neighbourhood:	Varsity View
Zoning Designation:	R2 – One and Two Unit Residential
	District
Proposed Use:	To create two residential development
	sites
Date Received:	November 2, 2021



Application No:	73/21
Applicant:	Webb Surveys
Civic Address:	2214 and 2216 York Avenue
Legal Description:	Lots 15 & 16, Block 27, Plan No. G771
Neighbourhood:	Queen Elizabeth
Zoning Designation:	R2 – One and Two Unit Residential
Proposed Use:	To create three residential development
	sites
Date Received:	November 16, 2021



Application No:	75/21
Applicant:	Meridian Surveys Ltd.
Civic Address:	533 and 535 Avenue H S
Legal Description:	Lot 11, Block 37, Plan No. 101365680
	and Lot 2, Block 37, Plan No. G1684
Neighbourhood:	Riversdale
Zoning Designation:	R2 – One and Two Unit Residential
	District
Proposed Use:	To create four residential development
	sites
Date Received:	November 29, 2021



Application No:	76/21
Applicant:	Webb Surveys
Civic Address:	203 8th Street W
Legal Description:	Lot 25, Block 2, Plan No. F4207
Neighbourhood:	Buena Vista
Zoning Designation:	R2 – One and Two Unit Residential
Proposed Use:	To create two residential development
	sites
Date Received:	December 21, 2021

