City of **Saskatoon**

Montgomery Place Grade -Separated Alternate Access February 8, 2024

N N N N N N N

Background crossings and report back when complete"

Purpose

•

Gather ideas on a grade-separated access for the Montgomery Place neighbourhood

Present a report for the Standing Policy Committee on Transportation

On November 9, 2022, the Standing Policy Committee on Transportation resolved: "That the Administration proceed with developing alternative neighbourhood access concepts for Montgomery Place, including stakeholder engagement, that does not include at-grade rail



Schedule

Gather Ideas


Winter 2024 (We are here)

Have your say the contact information below: Email: transportationsurvey@Saskatoon.ca Phone: 306-975-2476 **Mail:** Transportation Customer Service 222 – 3rd Avenue North Saskatoon, SK S7K 0J5

Summarize Ideas

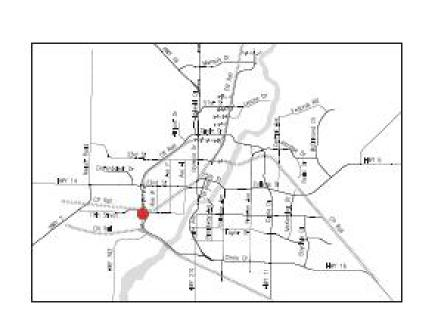


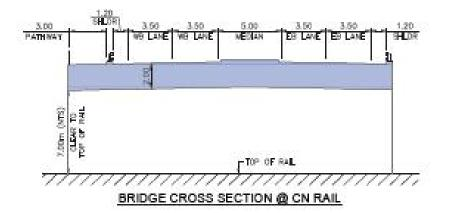
Comments and questions can be provided by phone, email, or mail using

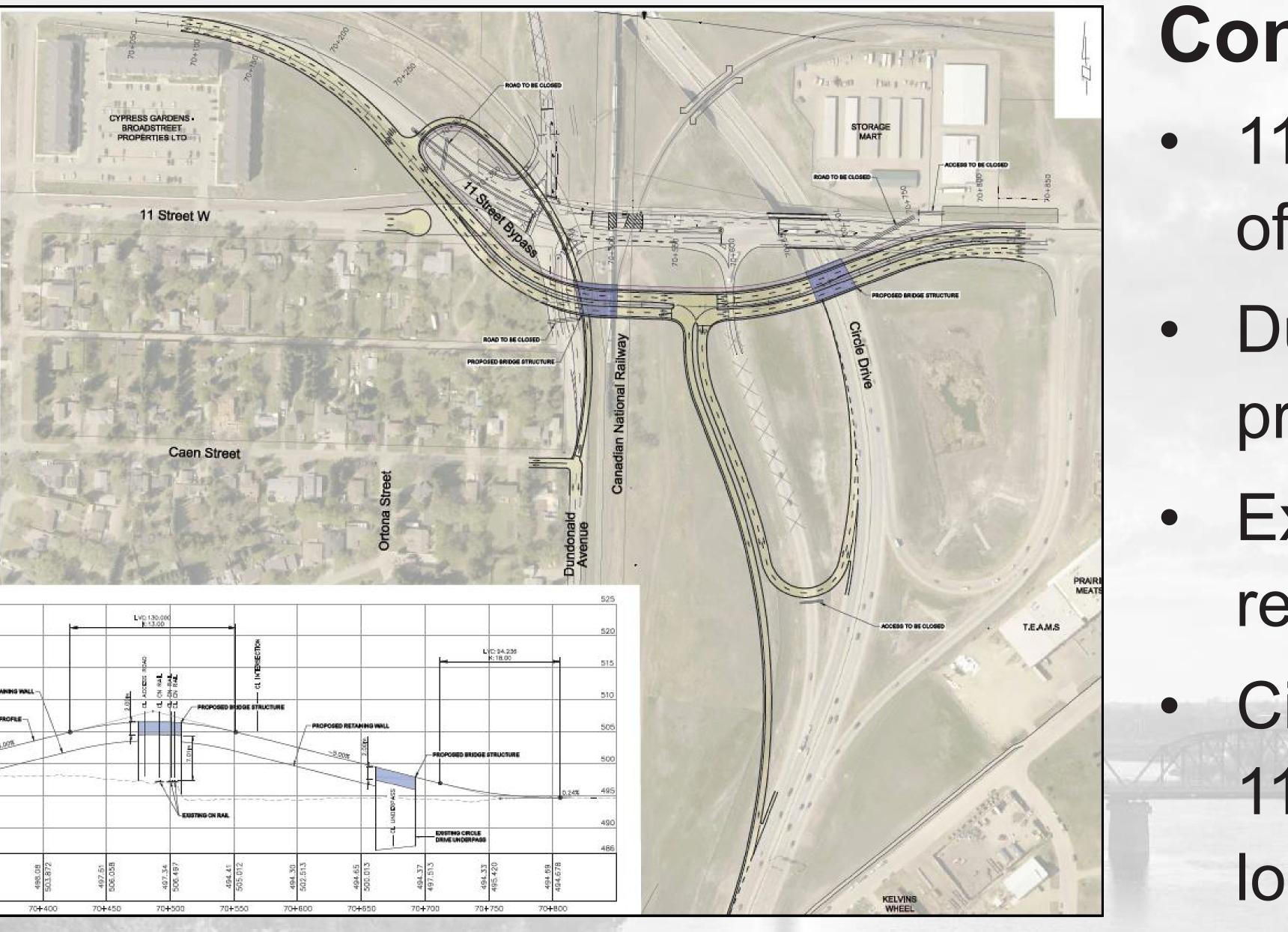




11th Street West Grade Separation (2021)







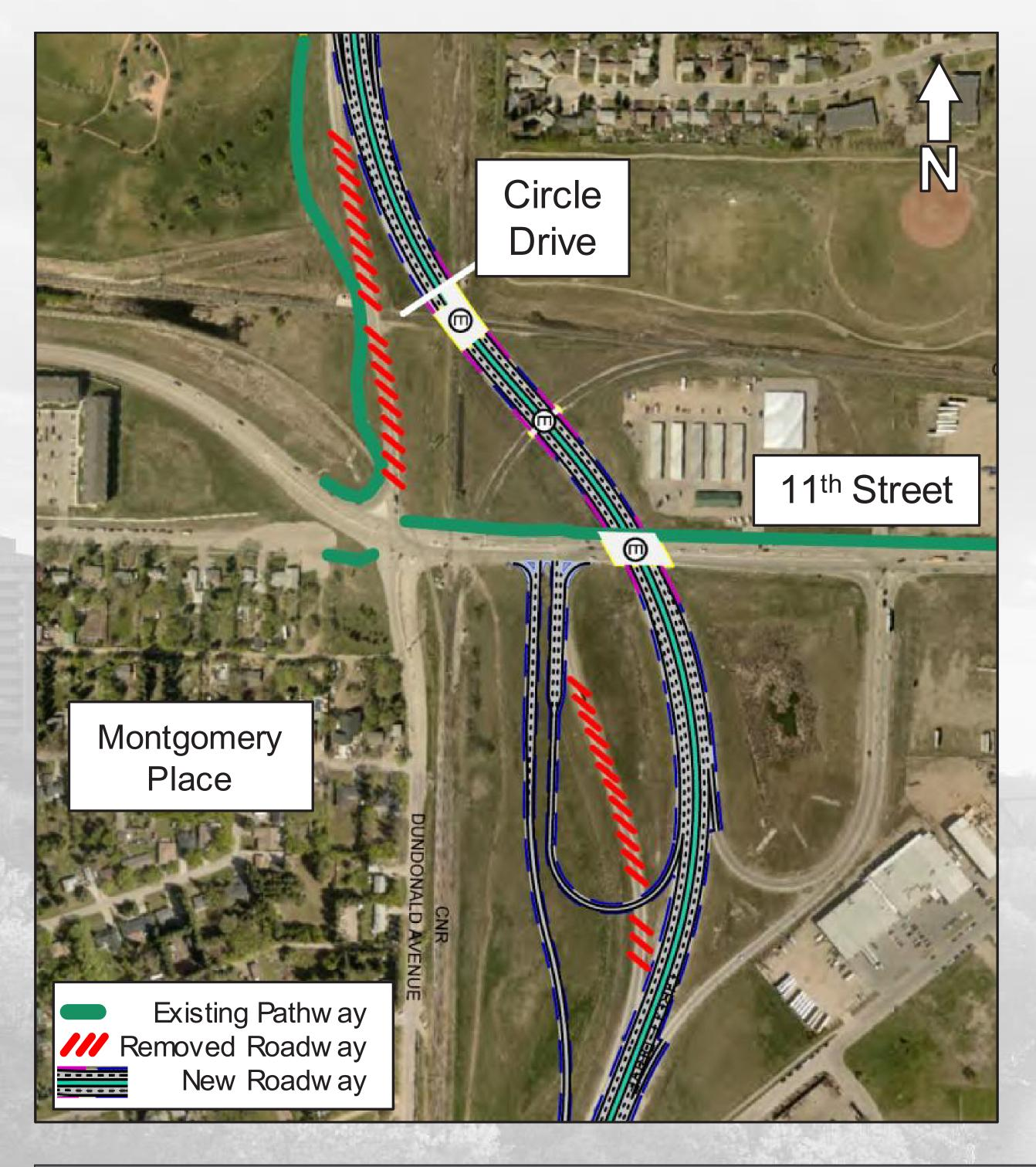
25											
20							-	LVC 135.400 0 13.400	-		
15		-	LVC:118.853 K:18.00		-			8	Beechow		
10				BISECT ON	PROPOSED RET				1 1 1 1 1 1 1 1 1 1 1 1 1 1 1 1 1 1 1		
6				d, NTE	PROPOSED ROAD				OPOSED BHOGE STRUC	2020 B	ISED RETAILIN
0					فسيسمه	200-1-1-		3.01m		1-	2.904 S
5	-180	27		-							
,	<u> </u>							LEXUSTIN	FON RAIL		
6			-	25			34				
499.78	498.84	497.97	497,47	497.31	427.93 501,372	488.08 503.872	497,51	497.34	494.41 505.012	494.30	404.65
70+100	70+150	70+200	70+250	70+300	70+350	70+400	70+450	70+500	70+550	70+600	70+65

Concept includes:

- 11th Street grade separation of rail crossing
- **Dundonald Avenue access**
- provided via a ramp
- Existing bridge structures rebuilt
- Circle Drive SB access to 11th Street replaced with loop ramp



Circle Drive West Functional Planning Study (2022)





- with loop ramp
- Does not impact existing bridge structures
- Does not separate rail lines from roadway traffic
- Council resolved that the Circle Drive West **Functional Planning Study and 11th Street** common construction project

Circle Drive SB access to 11th Street replaced

West Grade Separation be listed together as a

